TRINITY COUNTY BOARD OF SUPERVISORS

MINUTES MAY 18, 1999 TRINITY COUNTY LIBRARY MEETING ROOM WEAVERVILLE, CA

The Board of Supervisors, in and for the County of Trinity, State of California, meets in Regular Session at 9:00 a.m. and there are:

PRESENT SUPERVISORS: Chris Erikson, Paul Fackrell, Ralph Modine, Berry Stewart and Robert Reiss.

ABSENT SUPERVISORS: None.

Administrative Officer Jeannie Nix-Temple, present.

County Counsel David Hammer, present.

County Clerk Dero B. Forslund, absent and Deputy Clerk Nicole Miller, present.

Chairman Reiss, presiding.

ITEM NO.

CONVENES 9:00 A.M.; ADJOURNS 9:01 A.M. TO CLOSED SESSION

1 MEETS IN CLOSED SESSION: ANTICIPATED LITIGATION (GC 54956.9): ONE CASE - TRINDEL

RECONVENES 10:00 A.M. TO OPEN SESSION

PLEDGE OF ALLEGIANCE

Chairman reports on Closed Session: direction was given to County Counsel.

Subseq. 1 On motion of Supervisor Erikson, seconded by Supervisor Stewart and carried, agrees to discuss Trindel alternate appointment, for immediate action pursuant to Government Code Section 54954.2(b)(2).

On motion of Supervisor Erikson, seconded by Supervisor Stewart and carried, appoints Brian Muir, Auditor/Controller, as alternate for the Trindel Board of Directors.

2 CONSENT AGENDA

The Board examines the Consent Agenda Items presented for consideration and on motion of Supervisor Erikson, seconded by Supervisor Modine and carried, Consent Agenda Items 2 a. through 2 n., excluding Item 2 k., are approved with the following vote polled: 3-1-2-4-5-Yes.

2 a. Approves minutes of May 4, 1999, as submitted by Clerk.

2 b.	Adopts Resolution No. 34-99 authorizing representatives of Trinity County to examine confidential sales and use tax records of the State Board of Equalization pertaining to sales and use taxes collected by the Board of Equalization for the County.
2 c.	Adopts and authorizes Chairman to sign Resolution No. 35-99 authorizing Enforcement Assistance Grant Application;
	and
	authorizes Jeannie Nix-Temple, CAO/Executive Director, Health and Human Services, to sign the Enforcement Assistance Grant Application Cover Sheet.
2 d.	Approves Budget Increase No. 51-98/99 in the amount of \$251,718.46 from Provisions for Contingencies to General Services/Solid Waste: Construction, \$201,718.46; Rents/Leases of Equipment, \$50,000.00.
2 e.	Approves Budget Increase No. 52-98/99 in the amount of \$6,747.00 from Provisions for Contingencies to Sheriff for entering into the OCJP Law Enforcement Equipment Purchase Program.
2 f.	Approves Budget Transfer No. 53-98/99 for the Administration Department in the amount of \$4,512.00.
2 g.	Approves Journal Entry from the Department of Transportation for fuel purchased for Trinity Ambulance in the amount of \$405.18.
2 h.	Adopts and authorizes Chairman to sign Resolution No. 36-99 certifying the County's 1999 mileage of Maintained County Roads.
2 i.	Reimburses C. Bishop for services rendered for the purchase of frames, framing and coring services for five photos for the Hospital Dining room.
2 j.	Approves and authorizes Chairman to sign Cooperative Agreement with the U.S.F.S. Six Rivers National Forest for 10/1/98 through 9/30/99, campground patrol.
2 I.	Increases allocation of Assistant/Associate Planner from 4 to 5; and directs that said change be made to the Salary Schedule Allocation List and List of Alphabetical Positions, effective June 1, 1999.
2 m.	Approves request of Agriculture/Sealer of Weights and Measures department to establish summer flex hours.
2 n.	Appoints Blake Harris to the Trinity County Fair Board, representing District 4.
2 k.	On motion of Supervisor Fackrell, seconded by Supervisor Stewart and carried, approves increase in salary from \$3,756 to \$4,094 monthly for the Planning Director, effective May 1, 1999. 1-Abstain.
3	JEANNIE NIX-TEMPLE, COUNTY ADMINISTRATIVE OFFICER
3 a.	Reports on agenda meeting.

. .

3 b.	On motion of Supervisor Erikson, seconded by Supervisor Modine and carried, sets the salary of the Library Director at \$3,200 monthly;
	and
	on motion of Supervisor Erikson, seconded by Supervisor Fackrell and carried, accepts

the unanimous recommendation of the Selection Committee and authorizes County Administrative Officer to offer Godelieve Uyttenhove the Trinity County Library Director position, effective June 7, 1999; comments received from Pat Hamilton and David Ohde.

- 3 c. Sets date for labor relations grievance hearing for June 1, 1999 at 9:00 a.m. in Closed Session.
- 3 d. Reports from department heads John Whitaker reports on upcoming employee appreciation picnic.

RECESSES 10:10 A.M.; RECONVENES 10:15 A.M.

4 JOHN JELICICH, PLANNING DIRECTOR

Water Matters

• 4 a. On motion of Supervisor Modine, seconded by Supervisor Fackrell and carried, approves and authorizes Chairman to sign contract with Omni-Means Engineers and Planners of Redding for preliminary engineering services for flood protection of four existing bridges across the Trinity River, subject to routing for approval as to form and content.

MISC MATTERS

15

- 15 a. On motion of Supervisor Modine, seconded by Supervisor Erikson and carried, appoints Supervisor Fackrell as alternate on the Local Agency Formation Commission (LAFCo).
- 15 b. On motion of Supervisor Modine, seconded by Supervisor Fackrell and carried, acknowledges receipt of Prop. 65 Notice for property located in Hyampom, CA.
- 15 c. Miscellaneous reports received from Supervisors Modine, Reiss, Stewart and Erikson.
- 5 SHARON RUSSELL, NORTHCOAST EMS

On motion of Supervisor Stewart, seconded by Supervisor Erikson and carried, adopts and authorizes Chairman to sign Proclamation No. 37-99 designating the week of May 16-22, 1999 as Emergency Medical Services Week; with the following vote polled: 1-4-2-3-5-Yes;

and

presentation of the Kris Kelly Memorial Star of Life Award to Claudette Bushman and Jim Bruffett for outstanding performance in the Lake County EMS community.

6	JOHN HALL, TRINITY COUNTY LIFE SUPPORT
	Emergency Medical Services (EMS) Week Presentation.
	RECESSES 10:55 A.M.; RECONVENES 11:05 A.M.
7	MARK LANCASTER, TRINITY COUNTY RESOURCE CONSERVATION DISTRICT
	On motion of Supervisor Modine, seconded by Supervisor Erikson and carried, authorizes the County Administrative Officer and the Trinity County Resource Conservation District to negotiate, sign contracts and administer project for State Water Resources Control Board's Prop. 204 funds for the "Trinity River Watershed Forest Health and Fuels Reduction" project (\$400,000) for three years, subject to routing for approval as to form and content; comments received from Pat Frost.
15 d.	 Reports from County Counsel: 1. Updates Board on Trindel meeting. 2. Updates Board on County Counsel's Association meeting re land-use control seminar (memo will follow).
	RECESSES 11:15 A.M.; RECONVENES 11:30 A.M.
8	TRINITY RIVER COMMUNITY ACTION COMMITTEE RE GARBAGE PICK-UP SERVICE
	Considers request of Trinity River Community Action Committee to facilitate the recently terminated garbage service to recommence pick-up service on a temporary basis; comments received from Norm Evans, Ray Reel, John Whitaker, Denise Hamel, and Skip Workman.
	Supervisors Fackrell and Erikson will review the request of the Trinity River Community Action Committee with the Solid Waste Task Force and bring back to the Board for action.
9	OPEN AGENDA CONTINUED TO 3:00 P.M.
	RECESSES 12:35 P.M.; RECONVENES 1:35 P.M.
10	LINDA LINDSAY, RISK MANAGEMENT, APPEARS WITH PRESENTATION OF TRINDEL SAFETY AWARDS
	 Presentation of safety awards to the following county employees: a) Renie Tenneson, Road Department b) Cecil Hiett, Road Department c) Ken Britain, General Services d) Linda Patterson, Hospital
11	CAROL ELI, TRINITY COUNTY CHAMBER OF COMMERCE
	Annual Presentation.

•

12 ADJOURNS 2:05 P.M. SITTING AS TRANSPORTATION COMMISSION

12 a. On motion of Supervisor Modine, seconded by Supervisor Fackrell and carried, approves and authorizes Executive Secretary to sign Fund Transfer Agreement with Federal Aviation Administration to receive grant funds to participate in Interregional California Aviation System Plan.

RECONVENES 2:10 P.M. SITTING AS BOARD OF SUPERVISORS

- 13 JOHN JELICICH, PLANNING DIRECTOR
- 13 a. On motion of Supervisor Modine, seconded by Supervisor Erikson and carried, approves
 E-911 GIS Mapping Final CDBG Report General Planning/Technical Assistance
 Allocation 97-STBG-1188.
- 13 b. On motion of Supervisor Fackrell, seconded by Supervisor Stewart and carried, adopts and authorizes Chairman to sign Resolution No. 38-99 in support of ESRI GIS Software grant application, for the maintenance of the county database; with the following vote polled: 4-2-1-3-5-Yes.

RECESSES 2:15 P.M.; RECONVENES 2:30 P.M.

14 PAUL SCHMIDT, TRINITY COUNTY SHERIFF, APPEARS RE BALLOT MEASURE

Discusses request of Sheriff Schmidt to initiate a ballot measure for a specific tax to fund the Sheriff's Office for the following budget increase that would:

1. Provide a total 20% pay increase; 10% beginning January 1, 2000, with two additional pay steps to the Sheriff's Department pay schedule at 5% each, and modifying the required time between steps E and F to 2 1/2 years from 5 years. Time required between F and G and H would be three years.

2. Add two patrol positions to the current allocation bringing the number of patrol positions funded to fifteen.

3. Fund the three current federally funded COPS positions when that funding source expires in two years.

4. Establish funding for a stand alone dispatch unit separate from the Corrections Division that would have the sole function of 9-1-1 P.S.A.P./dispatch for all emergency service providers in the county.

Sheriff Schmidt is directed to look into the cost for the election, how the tax would be distributed, and to work with County Counsel on preparing the information within the time-frame necessary, to be placed on the November ballot; comments received from Charles Sanborn.

OPEN AGENDA

9

Duane Heryford appears with concern over the lack of a Building Inspector in Trinity County and the need for on-going operations in the Building Department.

- 9 cont....
 Frank Grow appears re 1) continuing services and immediate need for Building Department staffing; 2) future staffing of the Building Department (would like to see 2 full time inspectors and 1 full time engineer); 3) larger working space for the Building Department; and 4) offers help to the County with regard to the previous mentioned items on behalf of himself, Duane Heryford and Steve Metcalf.
- Subseq. 2 On motion of Supervisor Erikson, seconded by Supervisor Fackrell and carried, agrees to discuss and/or take action on problems and opportunities brought before the Board concerning the Building Department, for immediate action, pursuant to Government Code Section 54954.2(b)(2).

On motion of Supervisor Modine, seconded by Supervisor Erikson and carried, appoints Steve Metcalf, Duane Heryford and Frank Grow to serve on an advisory committee to the Board of Supervisors, which will sit on the interview panel for the Building Inspector and participate in discussions pertaining to the restructuring of the Building Department.

ADJOURNS 3:45 P.M. TO MEET IN REGULAR SESSION ON JUNE 1, 1999 AT 9:00 A.M.

All Ordinances introduced or enacted have been published or posted as provided in Government Code Section 25124.

QEBO B. FORSLUND, County Clerk and

Ex-Officio Clerk of the Board of Supervisors County of Trinity, State of California

٥ Ø

BOB REISS, Chairman Board of Supervisors, County of Trinity, State of California

EXHIBIT A TSS024 numeric Innely Co. STATE OF CALIFORNIA CITY / COUNTY ROADS MAINTAINED AND OTHER LOCAL ROADS KEY TO CODED INFORMATION SYS - ROAD SYSTEMS FIRST COLUMN SECOND AND THIRD COLUMN C - COUNTY MAINTAINED 01 - RURAL PRINCIPAL ARTERIAL - INTERSTATE N - NON COUNTY MAINTAINED 02 - RURAL OTHER PRINCIPAL ARTERIAL 06 - RURAL MINOR ARTERIAL 07 - RURAL MAJOR COLLECTOR 08 - RURAL MINOR COLLECTOR H - FOREST HWY 09 - RURAL LOCAL I HINDIAN 11 - URBAN PRINCIPAL ARTERIAL -INTERSTATE L - USBLM ROAD 12 - URBAN PRINCIPAL ARTERIAL - OTHER FWYS OR EXPWYS 14 - URBAN OTHER PRINCIPAL ARTERIAL 16 - URBAN MINOR ARTERIAL 17 - URBAN COLLECTOR 19 - LOCAL NON-ADD - SYSTEMS TOTAL CONTROL FIELD * - NON-ADD S - TOTAL L FIELD INTO ADDITIONAL SELECT, UNCONSTRUCTED & STATE HIGHWAYS CATEGORIES CINE CODE INDICATES PORTION OF ROUTE DESCRIBED IN PRECEDING LINE IS LOCATED IN OTHER LOCAL AGENCY C - COUNTY I - INCORPORATED CITY CONST STAT - CONSTRUCTION STATUS UC - UNCONSTRUCTED **IO - CODE INDICATES ROUTE IS LOCATED IN OTHER LOCAL AGENCY** C - COUNTY I - INCORPORATED CITY

FOURTH'S COLUMN SECTION STATES A - ROAD IN INDIAN RESERVATION B - ROAD IN USBLM **D** - FOREST DEVELOPMENT F - STATE FORESTRY

M - NATIONAL MILITARY N - OTHER NATIONAL 0 - OTHER STATE P - NATIONAL PARK OR MONUMENT R - ROAD IN US PARK OR MONUMENT

S - STATE PARK W - ROAD IN NATIONAL FOREST

PAGE

97-98 Revisionis 05/19/97

ŕ _

COUNTY ROADS MAINTAINED AND OTHER LOCAL ROADS

DIST GPTIEMROADCDNAMESYSLSEQNUMBERSEQROADOR STREETNUMBERNAMENUMBERNAMENAME(A) (B) (C) (D) (C)(C)GSEWALLRDA104COFFEECREEKRDMR02102SEWALLRDA104COFFEECREEKRDMRWRWR0210410COFFEECREEKRDNFBDRYSISCOWR0210410COFFEECREEKRDNFBDRYSISSCWR021051TRINITY DAMBLVDSN299NFBDRYSRSFSF02106EASTSIDERDNFBDRYSH003SRSFSFSF02112TRINITY DAMBLVDSN03ENDMRMMRM02113SCATECREEKSH003ENDMRMM02114POOLERD131MANRDENDMRM02115LONGCARVONRDSH033ENDMRMMRM02116SLATEMTNRD106EASTSIDERDMRMM02118SLATEMTNRD106EASTSIDERDMRMMMMMMMRMMMRMMM <td< th=""><th></th><th></th><th></th><th></th><th></th></td<>					
SEDNUMBER (C)NOMBER (C)NAME (C) <t< th=""><th>TRINITY</th><th>(TR I</th><th>\mathbb{R}^{n}</th><th></th><th>YEAR</th></t<>	TRINITY	(TR I	\mathbb{R}^{n}		YEAR
(A) (B) (C) (D) (E) (F) (G) (H) (I) (J) (K) (K) 02 102 SEWALL RD A104 COFFEE CREEK RD END NR 02 104 1 ODFFEE CREEK RD SH003 NF BDRY NR NR 02 105 1 TEINITY DAM BLVD SH299 N N BDRY SR SR 02 105 3 TRINITY DAM BLVD SH299 N N BDRY SR <	한 학생은 학교에 전 방법은 한 것이다. 이 것은 영상되었는 것 같은 것 같은 것을 알 것 같은 것	이 집에서는 가슴에 잘 가지지 않는 것이 수 없다. 이 가지 않는 것이 가슴을 가지?	물건 옷 중 한 2 여러 있다. 이번 2 2 2 2 2 2 2 2 2 2 2 2 2 2 2 2 2 2	동생의 승규는 옷을 물을 수 있었다. 그 이가 가슴을 다 한 것이 없다.	감독 이번에 다 나갔다. 남은 가 여러 가 너머지 않는 나는 것 같아요. 나는 것
02ID4IL COFFEE CREEK RD ID4SH003 ID COFFEE CREEK RDNF BDRY NF BDRYNF BDRY SIS CONR W HR021051TRINITY DAM BLVD SI TRINITY DAM BLVDSH299 N F BDRYN F BDRY SH003SRSR02106EAST SIDE RD170 VAN NESS RDSH003SR W 102106EAST SIDE RD170 VAN NESS RDSH003SR W 202112TRINITY ALPS RDSH003ENDMR W02113SLATE CREEK RDSH003ENDMR W02114POOLE RD151 MANN RDENDMR W02115LONG CANYON RDSH003ENDMR W02118SLATE MTN RD106 EAST SIDE RDENDMR W02119DELTA RD106 EAST SIDE RDENDMR W02120EAST FORK RDENDENDMR W02123SWIFT CREEK RDSH003ENDMR W02124NORTH FK CUT OFFSH003ENDMR W02125PROSPECTOR COURT104 COFFEE CR RDENDMR W02128HATCHET CREEK RDSH003ENDMR W02128HATCHET CREEK RDSH003ENDMR W02128HATCHET CREEK RDSH003ENDMR W02128HATCHET CREEK RDSH003ENDMR W02130BUCKEYE ARM RD105 TRINITY DAM BLVD ENDMR W02131 <t< td=""><td></td><td></td><td></td><td></td><td></td></t<>					
02 104 10 COFFEE CREEK RD NF BDRY SIS CO MR 02 105 1 TRINITY DAM BLVD SH299 N F BDRY SR SR N 1 02 106 EAST SIDE RD 170 VAN NESS RD SH003 SH V 2 02 112 TRINITY DAM BLVD N F BDRY SH003 SH V 2 02 106 EAST SIDE RD 170 VAN NESS RD SH003 SH V 2 02 112 TRINITY ALPS RD SH003 END MR W 02 113 SLATE CREEK RD SH003 END MR W 02 114 POOLE RD 131 MANN RD END MR W 02 115 LONG CANYON RD SH003 END MR W 02 118 SLATE MTN RD 106 EAST SIDE RD END MR W 02 120 EAST FORK RD END END MR W 02 121 BUANZA KING RD 106 EAST SIDE RD END MR W 02 122 BUANZA KING RD 106 EAST SIDE RD END MR W 02 123 SWFFT CREEK RD SH003 END MR W 02 124 NOR	02	SEWALL RD	A104 COFFEE CREEK R	DEND	MR
021051TRINITY DAM BLVD TRINITY DAM BLVD AM BLVDSH299 M F BDRYN F BDRY SH003SR SR M 102106EAST SIDE RDI70 VAN NESS RDSH003SR M 202112TRINITY ALPS RDSH003ENDMR M02113SLATE CREEK RDSH003ENDMR M02114POOLE RD151 MANN RDENDMR M02115LONG CANYON RDSH003ENDMR M02118SLATE MTN RD106 EAST SIDE RDENDMR M02119DELTA RD106 EAST SIDE RDENDMR M02120EAST FORK RDENDENDMR M02123SWIFT CREEK RDSH003ENDMR M02124NORTH FK CUT OFFSH003ENDMR M02125PROSPECTOR COURT104 COFFEE CR RDENDMR M02126DORLESKA COURT104 COFFEE CR RDENDMR M02128HATCHET CREEK RDSH003ENDMR M02131MANN RDSH003ENDMR M02132NCDEVITT RD151 MANN RDENDMR M02133RAMSHORN RDSH003SHA COMR M02134RAMSHORN RDSH003SHA COMR M	02 104	1 COFFEE CREEK RD	SH003	NF BDRY	MR W 9.440
D21053TRINITY DAM BLVDN E BDRYSH003SR W 1D2106EAST SIDE RD170 VAN NESS RDSH003SR W 2D2112TRINITY ALPS RDSH003ENDMR W02113SLATE CREEK RDSH003ENDMR W02114POOLE RD131 MANN RDENDMR W02115LONG CANYON RDSH003ENDMR W02116SLATE HTN RD106 EAST SIDE RDENDMR W02118SLATE HTN RD106 EAST SIDE RDENDMR W02119DELTA RD106 EAST SIDE RDENDMR W02120EAST FORK RDENDENDMR W02123SWIFT CREEK RDSH003ENDMR W02124NORTH FK CUT DFFSH003ENDMR W02125PROSPECTOR COURT104 COFFEE CR RDENDMR W02128HATCHET CREEK RDSH003ENDMR W02120EXA COURT104 COFFEE CR RDENDMR W02124NORTH FK CUT DFFSH003ENDMR W02126BUCKEYE ARM RD105 TRINITY DAM BLVD ENDMR W02131MANN RDSH003ENDMR W02132MCDEVITT RD131 MANN RDENDMR W02133RAMSHORN RDSH003SHA COMR W	02 104 1	0 COFFEE CREEK RD	NF BDRY	SIS CO	MR 9.740
02106EAST SIDE RD170 VAN NESS RDSH003SR W 202112TRINITY ALPS RDSH003ENDMR W02113SLATE, CREEK RDSH003ENDMR W02114POOLE RD131 MANN RDENDMR W02115LONG CANYON RDSH003ENDMR W02118SLATE MTN RD106 EAST SIDE RDENDMR W02119DELTA RD106 EAST SIDE RDENDMR W02120EAST FORK RDENDENDMR W02122BONANZA KING RD106 EAST SIDE RDENDMR W02123SWIFT CREEK RDSH003ENDMR W02124NORTH FK CUT OFFSH003ENDMR W02125PROSPECTOR COURT104 COFFEE CR RDENDMR W02128HATCHET CREEK RDSH003ENDMR W02130BUCKEYE ARM RD195 TRINITY DAM BLVDENDMR W02131MANN RDSH003ENDMR W02132MCDEVITT RD131 MANN RDENDMR W02133RAMSHORN RDSH033SHA COMR W02133RAMSHORN RDSH033SHA COMR W02133RAMSHORN RDSH033SHA COMR W02133RAMSHORN RDSH033SHA COMR W03134SH0403SH033SHA COMR W<					SR 5.440 SR W 19.620
02112TRINITY ALPS RDSH003ENDMRW02113SLATE CREEK RDSH003ENDMRW02114POOLE RD131MANN RDENDMRW02114POOLE RD131MANN RDENDMRW02115LONG CANYON RDSH003ENDMRW02119DELTA RD106EAST SIDE RDENDMRW02120EAST FORK RDENDENDMRW02120EAST FORK RD106EAST SIDE RDENDMRW02123SWIFT CREEK RDSH003ENDMRW02124NORTH FK CUT OFFSH003ENDMRW02128HATCHET CREEK RDSH003ENDMRW02130BUCKEYE ARM RD104COFFEE CR RDENDMRW02131MANN RDSH003ENDMRW02131MANN RDSH003ENDMRW02132MCDEVITT RD131MANN RDENDMRW02133RAMSHORN RDSH003SHA COMRW2					SR W 25.470
02113SLATE CREEK RDSH003ENDMRM02114PDOLE RD131MANN RDENDMRM02115LONG CANYON RDSH003ENDMRM02118SLATE MTN RD106 EAST SIDE RDENDMRM02119DELTA RD106 EAST SIDE RDENDMRM02120EAST FORK RDENDENDMRM02122BONANZA KING RD106 EAST SIDE RDENDMRM02123SWIFT CREEK RDSH003ENDMRM02124NORTH FK CUT OFFSH003ENDMRM02126DORLESKA COURT104 COFFEE CR RDENDMRM02128HATCHET CREEK RDSH003ENDMRM02130BUCKEYE ARM RD105 TRINITY DAM BLVDENDMRM02131MANN RDSH003ENDMRMM02132MCDEVITT RD131 MANN RDENDMRM		n n'n'n n'n de en eine e a die eerde an nee a bi	la sur qi ta prista a stretatiti dir riti 2011 super prista a r	an an tha	e en en en el en el
D2114POOLE RD131 MANN RDENDMR WD2115LONG CANYON RDSH003ENDMR WD2115LONG CANYON RDSH003ENDMR WD2118SLATE MTN RD106 EAST SIDE RDENDMR WD2119DELTA RD106 EAST SIDE RDENDMR WD2120EAST FORK RDENDENDMR WD2122BONANZA KING RD106 EAST SIDE RDENDMR WD2123SWIFT CREEK RDSH003ENDMR WD2124NORTH FK CUT OFFSH003ENDMR WD2126DORLESKA COURT104 COFFEE CR RDENDMR WD2128HATCHET CREEK RDSH003ENDMR WD2130BUCKEYE ARM RD105 TRINITY DAM BLVDENDMR WD2132MCDEVITT RD131 MANN RDENDMR WD2133RAMSHORN RDSH003SHA COMR W					MR ₩ 1.780
02115LONG CANYON RDSH003ENDMR W02118SLATE MTN RD106 EAST SIDE RDENDMR W02119DELTA RD106 EAST SIDE RDENDMR W02120EAST FORK RDENDENDMR W02122BONANZA KING RD106 EAST SIDE RDENDMR W02123SWIFT CREEK RDSH003ENDMR W02124NORTH FK CUT OFFSH003ENDMR W02126DORLESKA COURT104 COFFEE CR RDENDMR W02126DORLESKA COURT104 COFFEE CR RDENDMR W02128HATCHET CREEK RDSH003ENDMR W02130BUCKEYE ARM RD105 TRINITY DAM BLVD ENDMR W02131MANN RDSH003ENDMR W02132MCDEVITT RD131 MANN RDENDMR W02133RAMSHORN RDSH003SHA COMR W		SLATE CREEK RD	SH003		MR W 3.500
118SLATE MTN RD106 EAST SIDE RDENDMR W119DELTA RD106 EAST SIDE RDENDMR W122120EAST FORK RDENDENDMR W122122BONANZA KING RD106 EAST SIDE RDENDMR W122123SWIFT CREEK RDSH003ENDMR W124NORTH FK CUT OFFSH003ENDMR W125PROSPECTOR COURT104 COFFEE CR RDENDMR W126126DORLESKA COURT104 COFFEE CR RDENDMR W126128HATCHET CREEK RDSH003ENDMR W121130BUCKEYE ARM RD105 TRINITY DAM BLVD ENDMR W122130BUCKEYE ARM RD105 TRINITY DAM BLVD ENDMR W125131MANN RDSH003ENDMR W122132MCDEVITT RD131 MANN RDENDMR W123133RAMSHORN RDSH003SHA COMR W	114	POOLE RD	131 MANN RD	END	MR W .060
12119DELTA RD106EAST SIDE RDENDMRMRMR12120EAST FORK RDENDENDMRMRMRMRMR12120BONANZA KING RD106EAST SIDE RDENDMRMRMRMR123SWIFT CREEK RDSH003ENDMR<	115	LONG CANYON RD	SH003	END	MR W 2.640
D2120EAST FORK RDENDENDENDMR WD2122BONANZA KING RD106 EAST SIDE RDENDMR WD2123SWIFT CREEK RDSH003ENDMR WD2124NORTH FK CUT OFFSH003ENDMR WD2125PROSPECTOR COURT104 COFFEE CR RDENDMR WD2126DORLESKA COURT104 COFFEE CR RDENDMR WD2128HATCHET CREEK RDSH003ENDMR WD2130BUCKEYE ARM RD105 TRINITY DAM BLVD ENDMR WD2131MANN RDSH003ENDMR WD2133RAMSHORN RDSH003SHA COMR W)2 118	SLATE MTN RD	106 EAST SIDE RD	END	MR W 8.520
02122BONANZA KING RD106 EAST SIDE RDENDMR W02123SWIFT CREEK RDSH003ENDMR W02124NORTH FK CUT OFFSH003ENDMR W02125PROSPECTOR COURT104 COFFEE CR RDENDMR W02126DORLESKA COURT104 COFFEE CR RDENDMR W02128HATCHET CREEK RDSH003ENDMR W02130BUCKEYE ARM RD105 TRINITY DAM BLVD ENDMR W02131MANN RDSH003ENDMR W02132MCDEVITT RD131 MANN RDENDMR W	119	DELTA RD	106 EAST SIDE RD	END	MR W 5.340
02123SWIFT CREEK RDSH003ENDMR W02124NORTH FK CUT OFFSH003ENDMR W02125PROSPECTOR COURT104 COFFEE CR RDENDMR W02126DORLESKA COURT104 COFFEE CR RDENDMR W02128HATCHET CREEK RDSH003ENDMR W02130BUCKEYE ARM RD105 TRINITY DAM BLVD ENDMR W02131MANN RDSH003ENDMR W02132MCDEVITT RD131 MANN RDENDMR W02133RAMSHORN RDSH003SHA COMR W 24	02 120	EAST FORK RD	END	END	MR W 2.670
02124NORTH FK CUT OFFSH003ENDMR W02125PROSPECTOR COURT104 COFFEE CR RDENDMR W02126DORLESKA COURT104 COFFEE CR RDENDMR W02128HATCHET CREEK RDSH003ENDMR W02130BUCKEYE ARM RD105 TRINITY DAM BLVD ENDMR W02131MANN RDSH003ENDMR W02132MCDEVITT RD131 MANN RDENDMR W02133RAMSHORN RDSH003SHA COMR W 24	02 122	BONANZA KING RD	106 EAST SIDE RD	END	MR W 1.500
02125PROSPECTOR COURT104 COFFEE CR RDENDMR W02126DORLESKA COURT104 COFFEE CR RDENDMR W02128HATCHET CREEK RDSH003ENDMR W02130BUCKEYE ARM RD105 TRINITY DAM BLVD ENDMR W02131MANN RDSH003ENDMR W02132MCDEVITT RD131 MANN RDENDMR W02133RAMSHORN RDSH003SHA COMR W 21	02 123	SWIFT CREEK RD	SH003	END	MR W 3.270
02126DORLESKA COURT104 COFFEE CR RDENDMR W02128HATCHET CREEK RDSH003ENDMR W02130BUCKEYE ARM RD105 TRINITY DAM BLVD ENDMR W02131MANN RDSH003ENDMR W02132MCDEVITT RD131 MANN RDENDMR W02133RAMSHORN RDSH003SHA COMR W 24	124	NORTH FK CUT OFF	SH003	END	MR W .520
02128HATCHET CREEK RDSH003ENDMR W02130BUCKEYE ARM RD105 TRINITY DAM BLVD ENDMR W02131MANN RDSH003ENDMR W02132MCDEVITT RD131 MANN RDENDMR W02133RAMSHORN RDSH003SHA COMR W 24	02 125	PROSPECTOR COURT	104 COFFEE CR RD	END	MR W .200
02 130 BUCKEYE ARM RD 105 TRINITY DAM BLVD END MR W 02 131 MANN RD SHOO3 END MR W 02 132 MCDEVITT RD 131 MANN RD END MR W 02 133 RAMSHORN RD SHOO3 SHA CO MR W 20	02 126	DORLESKA COURT	104 COFFEE CR RD	END	MR W .080
02130BUCKEYE ARM RD105 TRINITY DAM BLVD ENDMR W02131MANN RDSH003ENDMR W02132MCDEVITT RD131 MANN RDENDMR W02133RAMSHORN RDSH003SHA COMR W 20	1911 - A.C L ANGUN 12010 (2010) (2012) 1911 - A.C L ANGUN 12010 (2012)		SH003	n conservative sector and the sector sector of the sector	MR W .280
02 131 MANN RD SH003 END MR W 02 132 MCDEVITT RD 131 MANN RD END MR W 02 133 RAMSHORN RD SH003 SHA CO MR W 20					
02 132 MCDEVITT RD 131 MANN RD END MR W 02 133 RAMSHORN RD SH003 SHA CO MR W 20					
02 133 RAMSHORN RD SH003 SHA CO MR W 20		ne ne sense monte altre me tre calculate sea. T		felika bilak disebut dari kelalah disebut dari kelak berbara. An	el en el
02 134 RAINIER RD END 54003 8080 MULE CR RD MR W					MR W 20.780
	134	RAINIER RD	END 544003	8080 MULE CR	RD MR W 3.230
02 135 EAGLE CREEK LOOP SH003 SH003 MR W 2	135	EAGLE CREEK LOOP	SH003	SH003	MR W 2.350

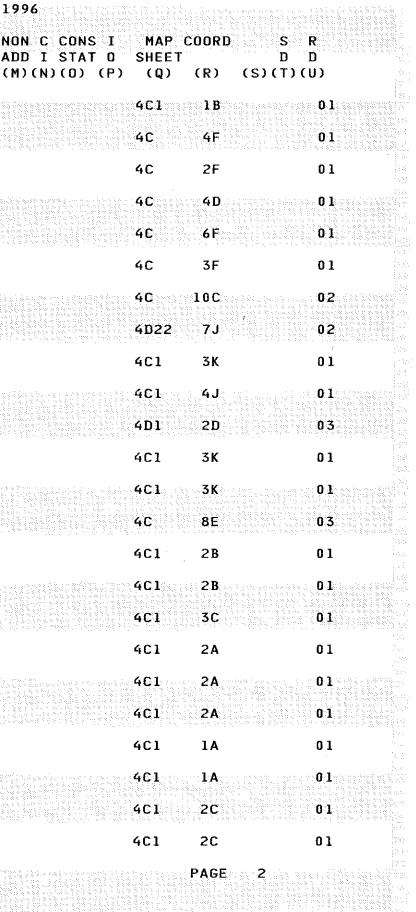
1996 NON C CONS I MAP COORD SR D D ADD I STAT O SHEET (M)(N)(O) (P) (Q) (R) (S)(T)(U) 01 4C1 2B 4C1 2B 01 4C1 2B 01 4D 5D 02 4D22 :4J.∖ 0.2 4D 1F 01 4C 10C 02 4D ି **1 C**ି 02 4C1 2C 01 4C1 2J 01 40 8 G 01 4C 01 8G 01 4C 6 G 40 6 G 01 4C1 01 3E 4C1 3E 01 4C1 2A 01 01 4C1 2A 4C 6F 01 4D 1 D 02 4C1 2C 01 01 4C1 2C 4C 01 3G 4C 10D 02 01 4C 4F PAGE

05/19/97

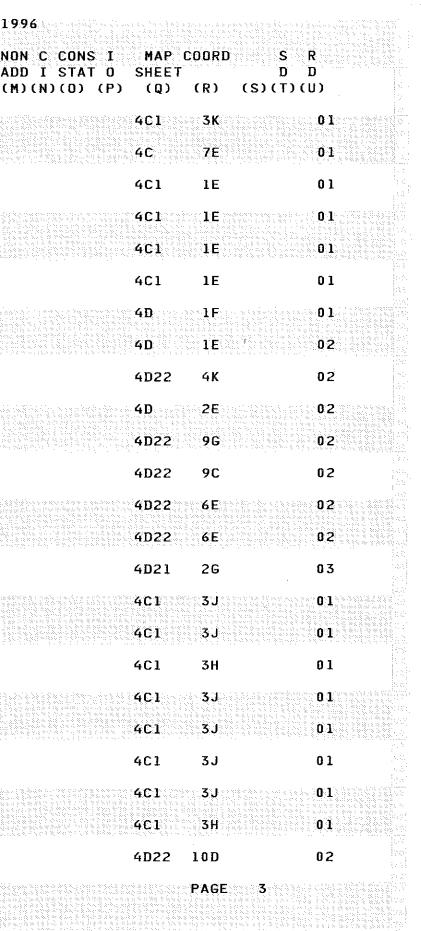
.



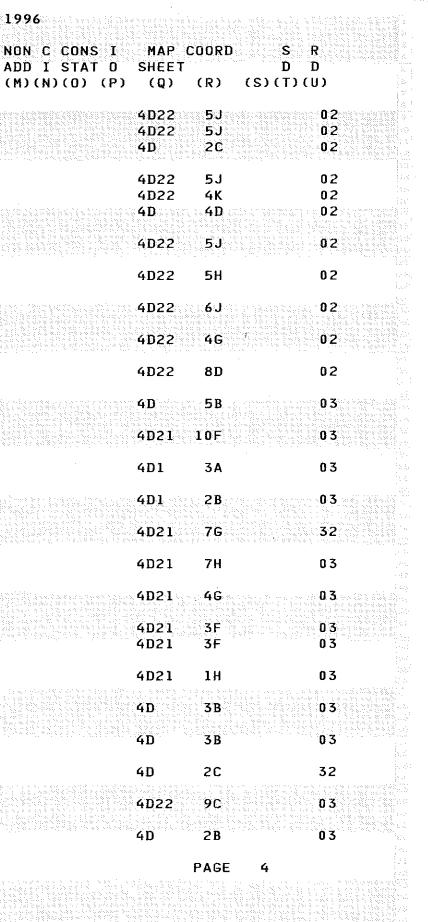
DIST GP	ITEM ROAD CD	NAME OF	FROM		то		SYS	LENGT
SEQ	NUMBER SEC	Q ROAD OR STREET	NUMBER	NAME	NUMBER	NAME	t VI, SE CARACE	eu Brielengo Pre
(A) (B)	(C) (D) (E)) (F)	(G)	(H)	(1)	(J)	(K)	(L)
02	136A	SO DERRICK FLAT R	D 104 COFFE	E CR RD	END		MR	.91
02	136B	NO DERRICK FLAT R	D SHOO3		END		MR	.95
02	137	BEAR CR LOOP RD	SH003		SH003		MR W	2.83
02	138	MIDDLETON RD	104 COFFE	E CR RD	END		MR	.21
02	139	BUCKEYE CR RD	SH003		END		MR W	.11
02	140	EAGLE CREEK RD	135 EAGLE	CREEK LOOP	END	an an ann an	MR	1.20
02	141	CEDAR STOCK RD	SH003		END		MR	.60
02	142	MTN VIEW DR	105 TRINI	TY DAM BLVD	END		MR	.26
02	143	GREENHORN DR	160 GUY C	OVINGTON DR	END		MR W	.75
02	144	SCENIC AVE	END		END		MR W	.35
02	145	RIVER RCH FRTG RD	SH299		SH299		MR	.31
02	146	MILLVIEW DR	160 GUY C	OVINGTON DR	143 GREEN	HORN DR	MR W	.37
02	147	KRISTEN CT	SH003		END	a na 1930. Na kata ang kala Na kata na kata na kata na kata	MR W	.02
02	148	HOBEL DUMP RD	SH003 STA	TE HWY	END		MR W	.20
02	150	MAYWOOD LN	104 COFFE	E CR RD	END		MR W	.08
02	151	HAZELWOOD LN	104 COFFE	E CR RD	END		MR W	.10
02	152	CARRVILLE LOOP	SH003		SH003		MR W	1.35
02	153	BILLYS PEAK DR	104 COFFE	E CR RD	156 BILLY	S PEAK CT	MR W	.21
02	154	PONDEROSA CT	153 BILLY	S PEAK DR	END		MR W	.07
02	155	WILLOW CT	153 BILLY	S PEAK DR	END		MR W	.06
02	156	BILLYS PEAK CT	153 BILLY	S PEAK DR	END		MR W	.06
02	157	CEDAR CT	153 BILLY	S PEAK DR	END		MR W	.07
02	158	CEDAR RD	131 MANN	RD	END		MR W	.30
02	159	PINE LANE	131 MANN	D D	158 CEDAR		MR W	.18



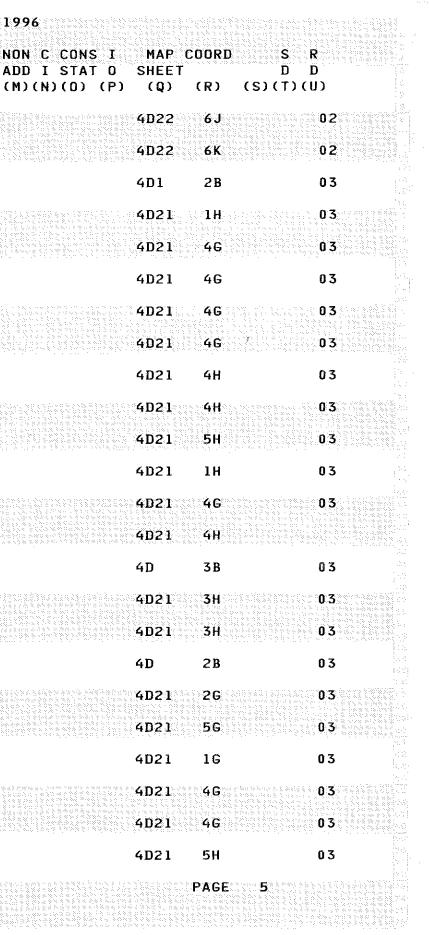
DIST GP	ITEM ROAD C	D NAME OF	FROM	TO		SYS	LENGTH	NON C CONS I	MAP
SEQ (A) (B)	NUMBER S	EQ ROAD OR STREET E) (F)	NUMBER NAME (G) (H)	NUMBER (I)	NAME (J)	(К)	(L)	ADD I STAT O (M)(N)(O) (P)	SHEE (Q)
02	160	GUY COVINGTON DR	SH003	END		MR W	1.490		4C1
02	161	NORWEGIAN RANCH R) SH003	END		MR W	.580		4C
02	163	LAKEVIEW DR	END	END		MR W	.290		4C1
02	164	EL DORADO WAY	SH003	END		MR W	.180		4C1
02	165	PLACER DR	164 EL DORADO WY	END		MR W	.270		4C1
)2	166	BONANZA WAY	163 LAKEVIEW DR	165 PLACE	ER DR	MR W	.090		4C1
02	170	VAN NESS RD	106 EAST SIDE RD	END		MR W	3.800		4D
)2	171	FAIRVIEW MARINA RI	D 105 TRINITY DAM I	SLVD END		MR W	.450		4D
02	173	FISH HATCHERY RD	211 DEADWOOD RD	END		MR W	.600		4D22
02	174	TRINITY PWRHS RD	105 TRINITY DAM			MR W	.470		4D
02	175	FAWN LODGE FS RD	5H299	END		MR	.200		4D22
02	176	POKER BAR RD	SH299	END		MR	1.700		4D22
)2	177	STEELHEAD CIR	222 BROWNS MTN RI) END		MR	.400		4D22
12	178	SALMON DR	222 BROWNS MTN RI) 177 STEEI	HEAD CIR	MR	.110		4D22
02	180	BROWNS RANCH RD	SH003	END		MR	.600		4D21
92	181	LAKE FOREST DR	SH003	END		MR	1.015		4C1
02	182A	LOWER LAKE VIEW D	R 181 LAKE FOREST I	IR END		MR	.319		4C1
20	182B	UPPER LAKE VIEW D	R 181 LAKE FOREST I	DR END		MR	.036		4C1
15	183	SUGAR PINE DR	182A LWR LAKE VIE	W END		MR	.212		4C1
02	184	TRINITY LAKE DR	181 LAKE FOREST I	DR END		MR	.212		4C1
02	185	PINE CONE CT	181 LAKE FOREST I	DR END		MR	.068		4C1
)2	186	FIR TREE CT	181 LAKE FOREST I)R END		MR	.066		4C1
02	187	ALPINE CT	181 LAKE FOREST I)R END		MR	.094		4C1
		LEWISTON RD	SH299	105 TOTNI	TY DAM BLVD	MD	5.840		4D22



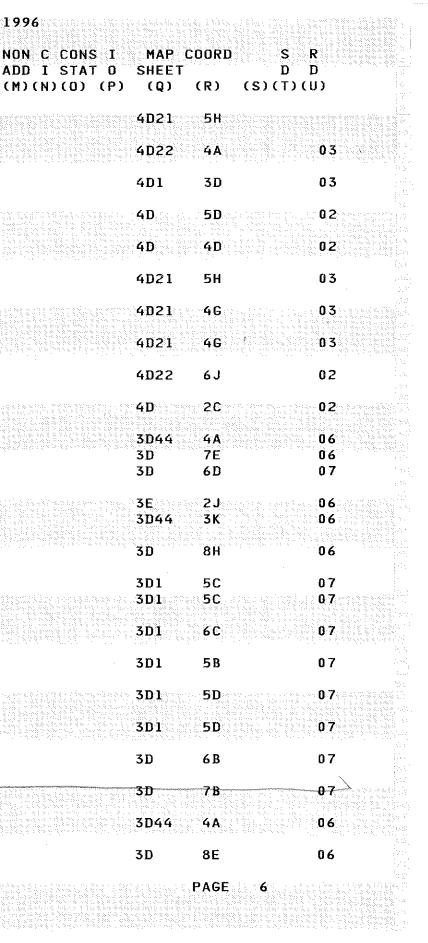
TRI	NITY	(TRI)			YEAR	1
SEQ I	ROAD CD NUMBER SEQ (D) (E)	NAME OF ROAD OR STREET (F)	FROM NUMBER NAME (g) (h)	TO NUMBER NAME (I) (J)	SYS (K)	LENGTH (L)	A
02 02 02	- 우수 있었는 것 같은 것을 지하는 것 같은 것	RUSH CREEK RD RUSH CREEK RD RUSH CREEK RD	105 TRINITY DAM BLV NF BDRY NF BDRY	D NF BDRY NF BDRY SH003	SR W Sr Sr W	.200 5.790 3.000	
02 02 02		DEADWOOD RD DEADWOOD RD DEADWOOD RD	212 LEWISTON TPK RD NF BDRY NF BDRY	NF BDRY NF BDRY Sha Co	NR MR W MR	.750 .500 7.160	
02	212	LEWISTON TPK RD	204 RUSH CR RD	8023 HOADLEY PEAKS	MR	6.540	
02	214	LEWISTON CEM RD	204 RUSH CR RD	END	MR	.210	
02	215	GOOSE RANCH RD	233 SCHOOL HSE RD	202 LEWISTON RD	MR	3.570	
02	216	RIVER ROCK DR	215 GOOSE RANCH RD	215	MR	.340	
02	217	WELLOCK RD	202 LEWISTON RD	END	MR	.280	
02	218	STEEL BRIDGE RD	SH299	END	MR	2.450	
02	219	UNION HILL RD	SH299	END	MR	4.250	
02	220	MARSHALL RANCH RD	SH003	SH003	MR	.440	
02	221	STEINER FLAT RD	SH299	END	MR	4.330	
02	222	BROWNS MTN RD	SH299	202 LEWISTON RD	MR	7.150	
02	223	LTL BROWNS CR RD	222 BROWNS MTN RD	END	MR	2.480	
02	224	RANSOME RD	SH299	END	MR	.330	
02 02	방법 것을 지지 못 한다. 이 위험 한 옷만했?	OREGON ST OREGON ST	SH299 WVA10 SAM LEE DR	WVA10 SAM LEE DR End	MR MR	.500 3.650	
02	226	CITY DUMP RD	SH003	END Seasons and a construction made as one we because	MR	.400	a te
02	228	E WEAVER CREEK RD	SH003	8070	MR W	2.810	
02	229	NORTH ROUNDY RD	232 ROUNDY RD	END	MR W	.100	
02	230	CHINA GULCH RD	SH003	204 RUSH CR RD	MR W	2.470	a þei star
02	231	OLD HIGHWAY	176 POKER BAR RD	202 LEWISTON RD	MR	1.300	
01	232	ROUNDY RD	SH003	SH003	MR	1.460	



n de la companya de La companya de la comp	RINITY	CTRI	3					YEAR
DIST GP ITE SEQ (A) (B) ((그 승규는 것 같이 승규가 있는 것이 가지 않는 것이 없어?	Q ROAD OR STREET	FROM Number (g)	NAME (H)	TO NUMBER (I)	NAME (J)	SYS (к)	LENGTH (L)
02	233	SCHOOL HSE RD	202 LEWIST	ON RD	212 TURI	NPIKE RD	MR	.270
02	234	CONNERS RD	212 LEWIST	N TURNPIKE	END		MR	.080
02	235	DC SCHOOL HSE RD	221 STEINE	R FLAT RD	END		MR	.220
02	236	AIRPORT RD	SH003		END		MR	.430
02	237	MARTIN ROAD	SH299		END		MR	.600
02	238	GOLF COURSE DR	239 GLEN RI	D	END		MR	.100
02	239	GLEN RD	SH299		END		MR	.520
02	240	DAVIS DR	SH299		END		MR	.180
02	241	BOUDREAUX RD	224 RANSOM	RD	END		MR	.160
02	242	WILSON RD	241 BOUDRE	AUX RD	END		MR	.070
02	243	COX RD	SH299		END		MR	.070
02	244	BRAYSHAW RD	236 AIRPOR	םא ז	END		MR	.120
02	245	NUGGET LANE	SH299		SH299		MR	.320
02	246	5 OAK RIDGE RD	237 MARTIN	RD	END		MR	.080
02	247	PLACER ST	228 E WEAVE	ER CR RD	228 E.W.	NER CR RI)	MR W	.270
02	248	PIONEER LN	237 MARTIN	RD	END		MR	.180
02	249	BENNETT RD	248 PIONEE	r ln	END		MR	.080
02	250	MEADOW RD	228 E WEAVE	ER CR. RD	228 E WE	EAVER CR RD	MR W	.200
02	251	TOWN RESERVOIR RD	SH003		END		MR	.080
02	252	PONDEROSA LN	SH299		END		MR	.110
02	253	FIVE CENT GULCH ST	SH003		END		MR	.250
02	254	FAIRWAY DR	238 GOLF C (UKSE DR HBE	END		MR	.240
02	255	BIRDIE CT	254 FAIRWAY	Y DR	END		MR	.031
02	257	INDUSTRIAL PK WY	SH299		END		MR	.620



TRIN	ITY	(TRI)			YE/
DIST GP ITEM	おおうりひょう かんりょう しょうや	NAME OF	FROM	TO	SYS	LENG
	UMBER SEQ (D) (E)	ROAD OR STREET (F)	NUMBER NAME (G) (H)	NUMBER NAME (I) (J)	(К)	(L)
02				END	MR	.08
02	258	ARBUCKLE CT	257 INDUSTRIAL	END	mĸ	
02	259	LANDECENA DR	223 LITTLE BROWN CR	END	MR	.1
02	260	RIVERVIEW RD	221 STEINER FLAT RD	END	MR	.4
02	261	BUCKHORN STA LOOP	SH299	SH299	MR	1
02	270	HENRIETTA RD	105 TRINITY DAM BLVD	END	MR	• 2
02	271	DRURY LN	SH299	END	MR	. 0.
02	272	MARK RD	239 GLEN RD	END	MR	• 0
02	273	MICHAEL RD	239 GLEN RD	END	MR	. 0
02	274	VIOLA LN	202 LEWISTON	215 GOOSE RCH RD	MR	.2
02	275	RUSH CREEK DR	SH003	204 RUSH CREEK RD	MR	•7
02	301	HYAMPOM RD	SH003	NF BDRY	SRS	3.2
02	301 15	HYAMPOM RD	NF BDRY	DIST 01 BDRY	SRSW	5.3
01	301 25	HYAMPOM RD	DIST O1 BDRY	370 HYAMPOM AP	SRSW	14.5
02 02	302 302 10	WILDWOOD RD WILDWOOD RD	SH036 NF BDRY	NF BDRY Shoo3	SR W SR	17.5
02	310	CARRIER GULCH RD	302 WILDWOOD RD	END	MR W	. 8
01		LOWER SO FORK RD	301 HYAMPOM RD	0.5 M S/MONROE CRK Hum co	MR W	7.1
01		LOWER SO FORK RD	0.5M S MONROE CRK	에는 사실 가지 않는 것 같은 것을 하는 것을 알려야 하는 것을 알려야 하는 것을 가지 않는 것을 가 같은 것을 같은 것은 것을 알려야 하는 것을 같은 것을 알려야 한다. 같은 것을 같은 것을 같은 것은 것을 같은 것을 같은 것을 알려야 하는 것을 알려야 하는 것을 같은 것을 알려야 한다.		
0 1	312 25	UPPER SO FORK RD	311 LWR SOUTH FORK	END	MR W	3
01	313	GARRETT RD	370 HYAMPOM AP RD	END	MR W	1.4
0 1	314	OLSEN CREEK RD	327 CORRAL BOTTOM	END	MR	.5
01	315	HYAMDOM SCHOOL HSE	327 CORRAL BOTTOM	END	MR	.1
~ 1.2.4 전 1.2.1 전 1.2.1 전 2.2 전 2.2 전 	> 316 ₫ €=	ana di laka la ki si laka ka da ka sa ka sa	301 HYAMPOM RD	er og hanna som	MR W	9.9
n Delete				END	ITK W	7.7
01 <u>verere</u>	316 A	ST JOHN LOOP RD	316 ST JOHN RD	316 ST JOHN RD	MR W	1.3
02	317	TULE CREEK RD	SH003	8030 OAK RIDGE RD	MR	3.6
u∠	a aya anin Yalarin Yaƙata Manan Kati					



TSS024

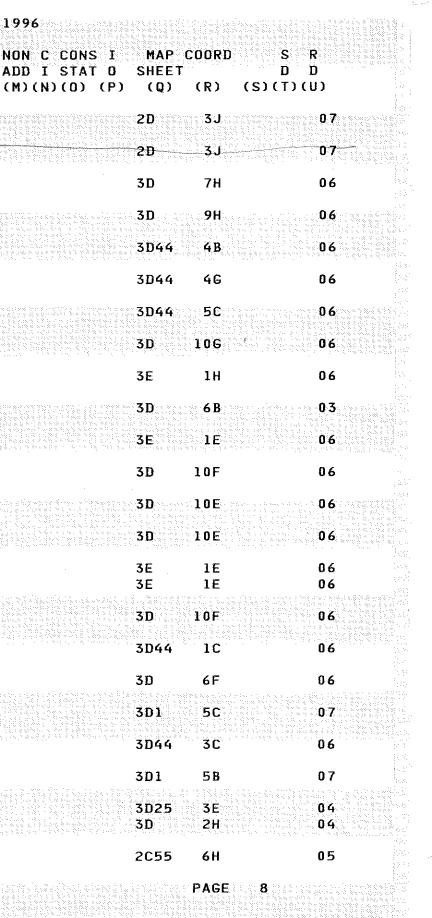
COUNTY ROADS MAINTAINED AND OTHER LOCAL ROADS

고려는 지수는 것 같아요. 한 것 같아?	ITEM ROAD	e al de la companya d	"此下"大力"之父之后,还不可以"大大汉"之"臣""兄父"之弟"汉宗神"之子"太子"。	FROM		TO	51 A M/**	SYS	LENGTH	NON C CONS I	へぞうえきしゃきえき	COORD	S R
SEQ (A) (B)		(E)	ROAD OR STREET (F)	NUMBER (G)	NAME (H)	NUMBER (I)	NAME (J)	(K)	(L)	ADD I STAT O (M)(N)(O) (P)	SHEET (Q)		D D (S)(T)(U)
02 02	319 319	10	MORGAN HILL RD Morgan Hill RD	SHOO3 NF BDRY		NË BDRY End		MR MR V	3.190 1.350		3D44 3D44	5B 5F	06 06
02 02 02	320 320	10	KINGSBURY RD KINGSBURY RD	319 MORGAN NF BDRY	HILL	NF BDRY End		MR MR V	1.800 1.750		3D44 3D44	5C 8D	06 06
02	321	0101	HAYFORK DUMP RD	SH003		END		MR	.500		3D44	6 B	0.6
02	322		MILL AVE	SH003		END		MR	.300		3D44	4E	06
02	323		BRADY RD	SH003		END		MR	2.390		3D44	4B	06
02 02	324 324	10	BIG CREEK RD BIG CREEK RD	SHOO3 NF BDRY		NF BDRY 8087		MR MR V	3.700 / 4.400		3D44 3D	4F 6F	06 06
02	325		FARMER RANCH RD	324 BIG CR	EEK RD	END		MR	.940		3D	6G	06
01	326		AMORT RD	END		311 LWR S	OUTH FORK	MR W	.013		3D1	5A	07
01	327		CORRAL BOTTOM RD	301 HYAMPO	MRD	8008		MR	4.840		3D1	5C	07
02	328	299 (299). Colorador Colorador	HARRISON RD	324 BIG CR	EEK RD	324 BIG (REEK RD	MR	.500		3D	6G	06
02	329		SUMMIT CREEK RD	SH003	: 61	NF BDRY	6 5 56 6 5 6 5	MR	1.200		3D	7H	06
02 02	329 329	1991 (S. 2019) (S. 2019)	SUMMIT CREEK RD SUMMIT CREEK RD	NF BDRY NF BDRY		NF BDRY SH 003		MR V MR	1 3.800 .840		3D 3D	7H 7J	0.6 0.6
02	330		SIMS CREEK RD	343 E FK H	AYFORK	END		MR V	1.600		3D	8J	06
02	331	statut <u>a taas</u> a	BARKER CREEK RD	SH003	isheed man binding to the state of the second	NF BDRY		MR	1.850	en e	3D	6G	06
02		10	BARKER CREEK RD	NF BDRY		8036 BARK	ER CREEK RD				3D	66	U.6
02	332		JORDON RD	SH003		END		MR	.230		4D	6 A	03
02	334		B BAR K RD	SH003		END		MR	2.880		4D	6 A	03
02 02	335 335	옷 이번에 앉았다. 한 것을	DEERLICK SPRINGS R DEERLICK SPRINGS R	날았다 가 있다. 한 것 같은 것 안 걸었던 것 것 것 같다.		onto de Naver de la compañía da la servicidad de	LICK KNOB	[2] S. N. B. S. M. D. N. S. K.	6.180 1.500		4D 4D	6 B 8 B	03 03
02	336		INDIAN CREEK RD	8067 E COU	NTY LINE	338 READ1	NG CR RD	MR	12.110		4D	7D	03
02	337		BLANCHARDS FLAT RD	335 DEER L	ICK SPRGS	338 READI	NG CR RD	SR	1.560		4D	6 B	03
02 02	338 338	1993 State 1993 State	READING CREEK RD READING CREEK RD	SH003 337 Blanch	· 같은 아이에 이 이 것 것 같아요? 그 가 아이지가 나가?		HARDS FLAT	MR MR	4.210 2.840		4D 4D	6 B 6 B	03 03
02	339	ante de la compañía	LANDACRE RD	317 TULE C		END	i d'Antonio e di mani antoni di man	MR	.700	en men ann an tha an tha tha an th	3D	8E	••••••••••••••••••••••••••••••••••••••

05/19/97

DIST GP I SEQ (A) (B) 01	NUMBER SEQ	NAME OF	FROM	ТО	SYS	LENGTH
01	(C) (D) (E)	ROAD OR STREET (F)	NUMBER NAME (G) (H)	NUMBER NAME (I) (J)	(К)	(L)
	340	MANZANITA RCH RD	311 LWR SOUTH FORK	END	MR W	.470
01 <u>Pelit</u>	<u> </u>	GATES RD	311 LWR SOUTH FORK	END	MR W	1.750
02	342	NELSON RD	329 SUMMIT CREEK RD	END	MR	.800
02	343	EAST FORK RD	302 WILDWOOD RD	8063	MR W	5.200
02	344	RIVERVIEW RD	SH003	HF27 BRIDGE RD	MR	1.250
02	345	EAST ROAD	SH003	END	MR	.300
02	346	HANGER LN	344 RIVERVIEW DR	END	MR	.070
02	347	13 DIPS RD	SH003	END	MR W	3.900
02	348	LANDIS GULCH RD	302 WILDWOOD RD	END	MR	.250
)2	349	HYMPOM DUMP RD	301 HYAMPOM RD	END	MR W	.047
02	350	WESTRIDGE RD	353 RATTLESNAKE	REGAN MDWS	MR W	2.680
)1	351	TRINITY PINES DR	SH036	354 POST MTN RD	MR W	2.740
1	352A	CHROME MINE RD	350 WESTRIDGE RD	353 RATTLESNAKE	MR W	.920
1	352B	CHROME MINE RD	8041A CHROME MINE	END	MR W	.250
)])])]	353 353 10	RATTLESNAKE RD RATTLESNAKE RD	8017 LWR RATTLESNK 354 Post MTN RD	354 POST MTN RD Shoo3	MR W MR W	5.010 3.600
D 1	354	POST MTN RD	353 RATTLESNAKE RD	SH036	MRW	3.500
02	355	CARTER GULCH RD	323 BRADY RD	END	MR	.960
)2	356	DEMOS CT	355 CARTER GULCH RD	END	MR	.300
01	360	HYAMPON SHOP RD	301 HYAMPON RD	END	MR	.250
02	361	EWING RD	323 CHRISTIE RD	END	MR	.320
02	370	HYAMPOM AIRPORT RD	301 HYAMPOM RD	END	MR W	1.040
02 02	401 401 10	CANYON CREEK RD Canyon Creek RD	SH299 NF BDRY	NF BDRY END	MR MR W	4.250 9.170
01	402 5	DENNY RD	SH299	8014 NEW RIVER RD	MR	22.470

05/19/97

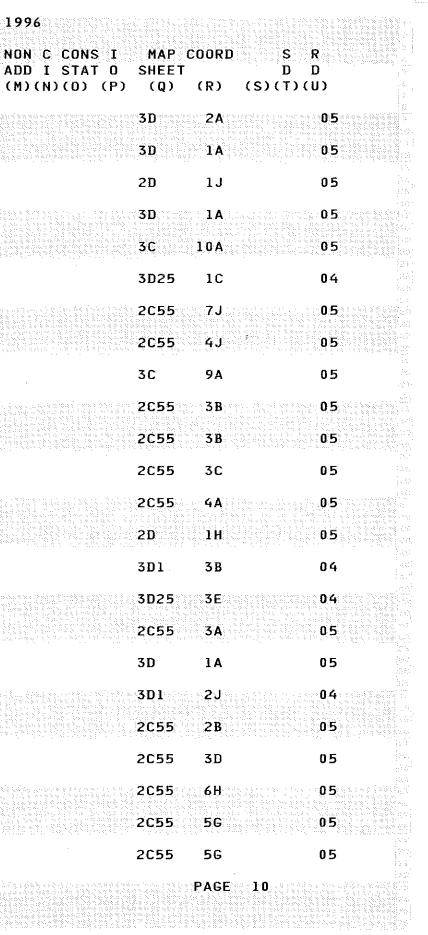


.

DIST GP SEQ	ITEM ROAD C	D NAME OF EQ ROAD OR STREET	FROM NUMBER NAME	TO NUMBER NAME	SYS	LENGTH	NON C CONS I Add I stat o	MAP Sheet	COORD	S R
	(C) (D) ((G) (H)	(I) (J)	(K)	(L)	(M)(N)(0) (P)			
12	410	RIFLERANGE RD	SH299	END	MR	.160		3D25	3 F	04
)2	411	SLATTERY GULCH RD	SH299	END	MR	1.130		3D25	2H	0'4
12	412	SKY RANCH RD	SH299	END	MR	3.150		3D25	4E	04
)2	413	DUTCH CREEK RD	SH299	415 RED HILL RD	MR	.400		3D25	3D	04
)2)2	MARINE CONTRACTOR AND AND A CONTRACTOR AND A SAME SAME	10 DUTCH CREEK RD 15 DUTCH CREEK RD	415 RED HILL RD NF BDRY	NF BORY End	MR W MR	2.850		3D25 3D25	7F 7F	04 04
)2	414	EVANS BAR RD	413 DUTCH CR RD	END	MR W	.800	ana na mili da ki da ka ka ka da da da ka	3D25	7G	04
)2	415	RED HILL RD	413 DUTCH CR RD	NF BDRY	MR	1.630		3D25	3D	
)2		10 RED HILL RD	NF BDRY	END	こうてき えにおう やそえをみる	2.410		3D25	1C	04
)2	416	JUNCTION C DUMP R	D SH299	ÉND	MR	.550	a an	3D25	3F	0 4
)1	417	UNDERWOOD MTN RD	SH299	END	MR W	2.780	a far anna an tra fra an an an an an	3D	2A	05
12	418	GRASSHOPPER FLT R	D 401 CANYON CR RD	END	MR W	.490		3C	10H	0.4
12	419	VALDOR RD	SH299	END	MR	.500		3D1	SD	04
)2	420	POWER HOUSE RD	401 CANYON CR RD	SH299	MR	.860	a water a state of the state of	3D1	3D	04
12	421	EAST FORK RD	SH299	NF BDRY	MR	.350		3D	2G	04
12	421	10 EAST FORK RD	NF BDRY	END	MR W	7.350		3D	2G	04
12	422	CEMETERY RD	SH299	END	MR	.100		3 D	2G	04
12	423	LANNAGAN RD	421 EAST FORK RD	END	MR	.200		3D	26	04
12	424	MONTGOMERY RD	421 EAST FORK RD	END	MR W	.080		3D	16	04
12	426	WHEEL GULCH RD	SH299	END	MR	.240		3D	3F	04
12	427	PATTISON RANCH RD	그는 사람은 방법을 가져 주려 운영을 방법을 위한 위한 일부가 있는 것이라는 것이다. 것이다.	u sa si sa sa shi oʻn bi 1970 di 1973 a shi sha u su da shi sha ba	MR W	1.280		3D1	2H	04
12	428	PRICE CR	470 427 CORRAL BOTTOM F	RD END	MR W	1.060		3D1	2Н	04
1	429	PRAIRIE CREEK RD	SH299	END	MR	.380		3D	20	04
1	430	SWEDE CREEK RD	SH299	END	MR	.670		3D	2C	05
11	432	FRIEDRICH RD	SH299	END	MR W	.900		3D	2A	05
1	433	DOSE RD	417 UNDERWOOD MTN	END	MR W	.040		3D	2A	05
									PAGE	9

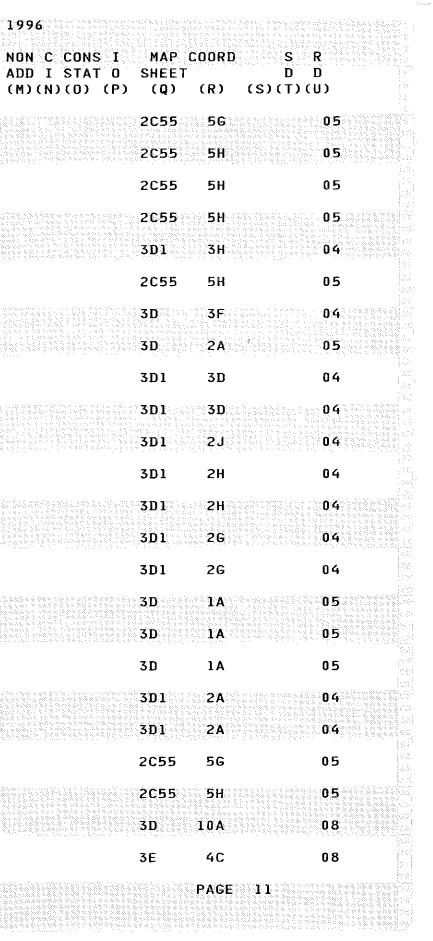
05/19/97

	TRINITY	(TR1	•					YEAR
DIST GP 1 SEQ (A) (B)	ITEM ROAD CD Number Se (C) (D) (E	Q ROAD OR STREET	FROM NUMBER NAME (G) (H)	TO NUMBER (I)	NAME (J)	SYS (K)		ENGTH (l)
01	434	KAUT RD	433 DOSE RD	END		MR	W	.630
01	435	HENNESSEY RD	SH299	447 SOUTH F	FORK RD	MR	W 1	1.630
01	437	MOSS OLD MILL RD	435 HENNESSEY RD	END		MR	W	.570
01	438	VETERANS HALL RD	SH299	END		MR		.370
01	439	BERG RD	SH299	END		MR		.78
02	440	SENGER RD	415 RED HILL RD	END		MR	W	.600
01	441	FISHER RD	402 DENNY RD	END		MR	W	.90(
01	442	WALLEN RANCH RD	402 DENNY RD	END		MR	W	.28
01	443	BYOFF RD	402	END		MR	W :	3.00
01	444	SAYLER LOOP RD	SH299	END		MR	Wasa	2.36
01	445	FOUNTAIN RANCH RD	444 SALYER LOOP RD	END		MR	W	1.53
01	446	FERGUSON RD	445 FOUNTAIN RCH RD	END		MR	W	.02
01	447	SOUTH FORK RD	SH299	END		MR	W	9.96
01	448	CARPENTER RD	447 SOUTH FORK RD	END		MR		.63
02	449	CONNOR CREEK RD	415 RED HILL RD	END		MR	W	.20
02	450	GILZEAN RD	SH299	END		MR		.20
01	451	RAILS RD	444 SALYER LOOP RD	END		MR	W	.35
01	452	BURNT RANCH SCH RD	SH299	474 PONY E)	PRESS WY	MR	W	.35
02	453	RANGER STATION RD	SH299	SH299		MR	W	.50
01	454	CAMPBELL RIDGE RD	444 SALYER LOOP RD	HUM CO		MR	W I	5.70
01	455	COUNCILMAN RD	445 FOUNTAIN RANCH	END		MR	W	.40
01	456	HAWKINS BAR RD	402 DENNY RD	END		MR	Willia Milaite	1.63
01	457	CHINQUAPIN RD	456 HAWKINS BAR RD	456 HAWKINS	S BAR RD	MR	W	.16
	458	BIG OAK RD	456 HAWKINS BAR RD	456 HAWKINS		MR	1.1	.22



		TRINI	ΤY				(TRI)									YEAR	1996		en Con Constante Constante Constante
1 - 5 A.A., 1 A. A.A. A.A. A.	SEQ		n Nie na sie see	이 집 수 없는 것 것 같아?	NAME Road	요네, 사람은 너무 있는	REET	NUMI (g)		NAME (H)		NUMB (I)		NAME (J)	SY (K	etie tiku "	LENGTH (L)	NON C COM ADD I STA (M)(N)(O)	AT O	<pre></pre>
01			459		CHINA	FLAT	RD	456	HAWKIN	IS BAR	RD	456	HAWKINS	BAR RD	MR	W	.700			1
01			460		LONE	PINE I	RD	402	DENNY	RD		459	CHINA F	LAT RD	MR	W	.360			
01	n. 1. korusa	a maan tanzan tata	461		FLAME	TREE	RD	402	DENNY	RD	un en el de bluere de	END	12 (M 12 M 24 M 2 M 2 M 2 M 2 M 2 M 2 M 2 M 2 M	an fan Santa an an Angelan a' an Angelan an A Angelan an Angelan an An	MR	W	.170			ĩ
01			462		COON	CREEK	RD	461	FLAME	TREE	RD	END			MR	W	.200		e faguarge basa National de la casa	Ĩ
02			463		BIG B	AR DUI	MP RD	470	CORRAL	. вотт	OM RD	END			MR	W	.350			
02			464		MADRO	NE LN		456				END			MR	W	.110			î
02			465		ROSE	RD		SH29	9			END			MR		.150			
01			466		BURNT	RCH 1	DUMP RD	SH29	99			END			MR		.400			
02			467		UPPER	RD		420	POWER	HOUSE	RD	END			MR		.180			7
02			468		LOWER	RD		420	POWER	HOUSE	RD	END			MR		.120			
02			469		KENNE	DY RD		428	PRICE	СК		END			MR	W	.150			
02			470		CORRA	L BOT	TOM RD	42 <i>7</i> *	54299	>		8008			MR	W	.750			
02			471		USFS	CAMP	RD	470	CORRAL	. вотт	OM RD	END			MR	W	.250			7
02			472		DEADW	00D C	Γ	473	LAKEWO	DOD DR		END			MR		.040			N
02			473		LAKEW		RIVE	427	PATTIS	SON RC	HRD	END			MR		.240			2
02			474		PONY	EXPRES	SS WY	452	BURNT	RCH S	CL RD	END			MR		1.320			3
02			475		STAGE	COACI	H DR	474	PONY E	XPRES	S WY	END			MR		.160			2
02			476		HORSE	SHOE I	LN	474	PONY E	XPRES	S WY	END			MR		.110			3
02			478		WINTU	PASS	RD	479	CHIMA	IKO R	D	END			MR		.430			. 7
02			479		CHIMA	RIKO I	RD	END				END			MR		.210			N
01			480		TRINI	тү ст		456	HAWKIN	IS BAR	RD	END			MR	W	.080			2
01			481		CHINA	СТ		459	CHINA	FLAT	RD	END			MR	W	.030			ć
01			501		MAD R	IVER I	RD	SHO3	i6			END			SR	W 3	28.670			3
0 1			502		RUTH	ZENIA	RD	501	MAD RI	V RD		511			SR	W :	14.360			3
																				1.20 (C) (C) 1.20 (C) (C) 1.20 (C) (C)

05/19/97



and purchase and

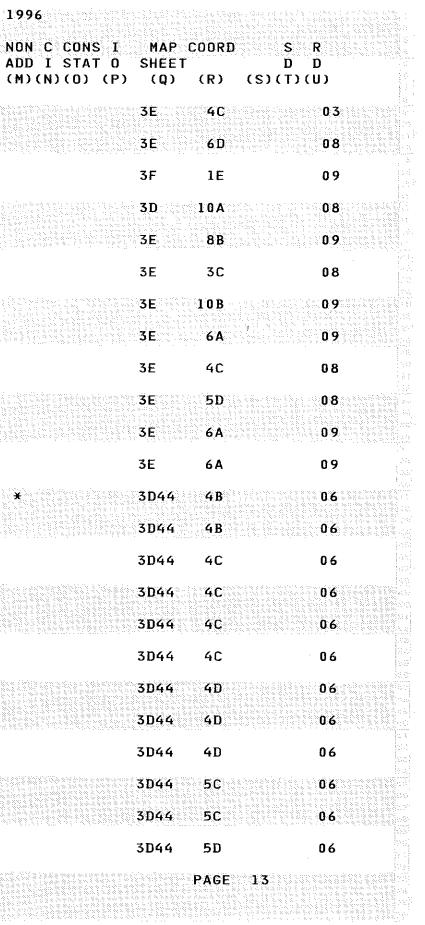
STATE OF CALIFORNIA

TSS024

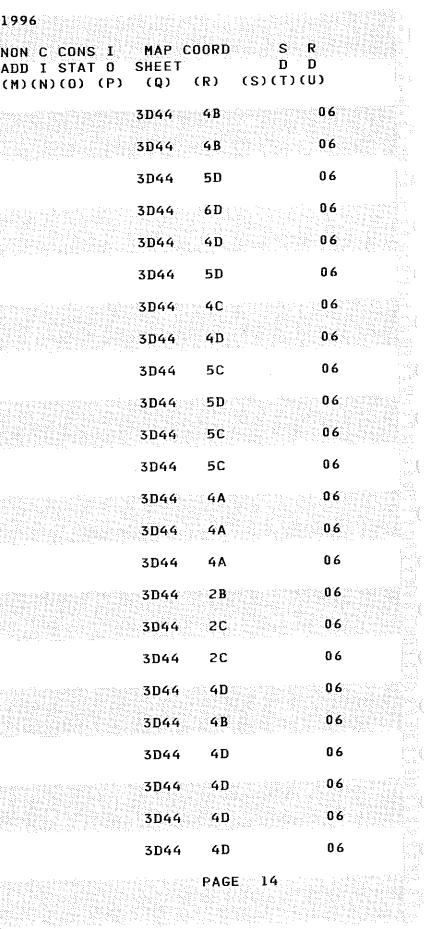
COUNTY ROADS MAINTAINED AND OTHER LOCAL ROADS

	TRINITY	(TRI)			YEAR	1996		
DIST GP	ITEM ROAD CI	D NAME OF	FROM	то	SYS	LENGTH	NON C CONS I	MAP CO	DRD S R
SEQ		EQ ROAD OR STREET	NUMBER NAME	NUMBER	NAME	. 1	ADD I STAT O	SHEET	
(A) (B)	(C) (D) (E	E) (F)	(G) (H)	(1)	(J) (K)	(L)	(M)(N)(O) (P)	(Q) (I	<pre>{) (\$)(1)(0)</pre>
01	502	5 RUTH ZENIA RD	511	516 ALDER	PT BLUFF SRSW	12.180		3E 4	4A 09
01	503	ZENIA LAKE MTN RD	502 RUTH ZENIA R	D NF BDRY	SR	6.900		3E (6A 09
01	503	5 ZENIA LAKE MTN RD	NF BDRY	NF BDRY	SR W	a provinsi na prijektiva se		(i) A. S. M. Martin, M. M. M. Martin, M. M. M. M. Martin, M.	7B 09
01	503	LO ZENIA LAKE MTN RD	NF BDRY	NF BDRY	SR	.480		3E 7	7B 09
01		15 ZENIA LAKE MTN RD	NF BDRY	NF BDRY	SR W				3B 09
01	(とうく)) コリス あんしょう とんえんちんきょう	20 ZENIA LAKE MTN RD	NF BDRY	NF BDRY	SR CD U	the share the second second second		사용 승규는 도가에도 적 수 있다. 이 것 같아?	3B 09
01 01	- そうぞうしゃ コイト ひとめ ひとうせい ショウ ねんかいじょ しんじりょう	25 ZENIA LAKE MTN RD 30 ZENIA LAKE MTN RD	NF BDRY NF BDRY	NF BDRY NF BDRY	SR W SR	.360 1.880		Solution (a) A 10 (2016) A 10 (2016)	3B 09 3B 09
01	지수는 것 것 않는 것도 것 같은 것이 가지 못 하겠다. 것 같은 것이 가지 않는 것이 가지 않는 것이 가지 않는 것이 같이 나라 가지 않는 것이 같이 나라 가지 않는 것이 같이 있다. 것이 가지 않는 것이 같이 있다. 것이 있는 것이 같이 있는 것이 있는 것이 있는 것이 있는 것이 있는 것이 있는 것이 없다. 것이 있는 것이 없는 것이 없 않는 것이 없는 것이 않는 것이 않이 않는 것이 없는 것이 없 않이 않는 것이 않는 것이 없는 것이 없는 것이 없는 것이 없는 것이 없는 것이 않는 것이 없는 것이 않는 것이 없는 것이 않는 것이 없는 것이 않이 않는 것이 않이 않는 것이 않이 않이 않이 않이 않는 것이 않이 않이 않는 것이 않는 것이 않이	35 ZENIA LAKE MIN RD	NF BDRY	NF BDRY	REESERED DE LA CELLE COURCE DE PARTAR.	1.560		an an an Chuiltean Chui	3B 09
01		TO ZENIA LAKE MIN RD	NF BDRY	NF BDRY	SR	2.580			9B 09
01		5 ZENIA LAKE MTN RD	NF BDRY	NF BDRY	SR W	2.660		3E 9	PC 09
01	************************************	50 ZENIA LAKE MTN RD	NF BDRY	이 이는 것은 것이 집에서 같은 것 수 없는 것 같아. 집에는 것이 가지 않는 것이 없는 것이 같아.	CH HOUSE RD SR	1.180		法意关注的 化二溴化 建糖品 机合数) C
01	503	55 ZENIA LAKE MTN RD	531 OLD SCH HOUS	E RD MEN CO	MR	5.230		3E 10) B 09
01	511	VAN DUZEN RD	502 RUTH ZENIA R	D SH036	SRSW	15.400		3E 4	4B 08
01	512	E VAN DUZEN RD N	512 VAN DUZEN RD	END	MD U	1.000		3E 2	2A 08
01	512	5 E VAN DUZEN RD S	512 VAN DUZEN RD	END		1.000	atta a contra a da a se a se		2 A E SARA - E O DAN 08 26663
V. 7 									· "你们,我们的你的,你不知道,我们不是你的你?""你们,你不是你的。" And and "我们的你?""你们,我们不是你的,我们们不是你的?""你们,你们不是你的。" And and "你?""你?""你?""你?""你?""你?""你?""你?""你?""你?"
02	513	VAN DUZEN DUMP RD	511 VAN DUZEN RD	END	MR W	.270		3E	03
02	514	Zoded din. HOLLY RD	502 RUTH ZENIA R	D END	MR W	.700		3E 4	iC 08
01	515E	HETTENSHAW RD	502 RUTH ZENIA R	DEND	MR W	.800		3E.	6 B
01	515W	5 HETTENSHAW RD	502 RUTH ZENIA R	DEND	MR W	1.800		3E 4	•B 08
01	516	ALDER PT BLUFF RD	502 RUTH ZENIA R	D HUM CO	SRS	6.700		3E 6	5A 09
01	517	BURGESS RCH RD	502 RUTH ZENIA R	D 503 ZENIA	LAKE MTN MR	3.100		3E	5A 09
о. Л. т	E10		ENT ZENITA LK MIN		MO	1.050		a internationalista a la sub- Nationalista a la sub- Na tionalista a la sub- Nationalista a la sub-	5A 09
0 1 0 1	지수는 것이에서 이상 것 같아? 것에서 안 것 위한 안 안 했다.	LO BLUFF CREEK RD 10 BLUFF CREEK RD	503 ZENIA LK MTN NF BDRY	RD NF BDRY END	MR MR W	2.050	같았다. 전 2011년 2010년 2011년 2011년 2011년 2011년 신 - 1912년 - 1914년 2011년 201 - 1911년 - 1911년 - 1911년 2011년 201	en el la completa de la construction de la completa	5 A 5 B 09
01	519	PEAK RD	503 ZENIA LAKE M	TN HUM CO	SR	6.730		3E 7	7A 09
01	520	LONG RIDGE RD	503 ZENIA LAKE M	TN NF BDRY	MR W	2.000		3E 8	3B 09
01 01		LONG RIDGE RD	NF BDRY	NF BDRY	MR W	1.200			3B 09
0 1	한 것 같은 지지만 다니 지지는 것이 많이 많이 많을 것 같은 것 같다.	20 LONG RIDGE RD	NF BDRY	END	MR W	a dadi. Kabupatén N.Y.	* * · 한 * 한 * 한 한 후 * \$ \$ 한 한 한 \$ \$ 5 한 한 한 한 한 * * * · 한 * 한 * 한 * 한 * * \$ \$ \$ \$ \$ \$ \$ \$ \$ \$ \$	the second second second second	SC 09
01	521	HOAGLIN RD	503 ZENIA LAKE M'	TN END	MR	4.080	ny ny dala y ny fisiana 2001 milana amin'ny fisiana amin'ny fisiana	3E 8	3B 09
01	522	BETTS RD	503 ZENIA LAKE M	TN NF BDRY	MR W	.650		3E 10	IC. 09
01	가 잘 있어졌다. 아이는 아이는 이상 이 가지 않는 것 같아. 이 가지 않는 것 같아.	IO BETTS RD	NF BDRY	END	MR	2.400	ちょうし かいてんえん うちゃうやく かくかいがくめん	3E 10	a na kaominin' averant desira de la construction de la construction de la definit de la construction de la const
01	524	BARRY CREEK RD	501 MAD RIVER RD	END	MR W	1.130		3E 6	5D 08
								e de la compañía de P A	GE 12
	1. 1. 1. 1. 1. 1. 1. 1. 1. 1. 1. 1. 1. 1						~~~~~~~~~~~~~~~~~~~~~~~~~~~~~~~~~~~~~~		

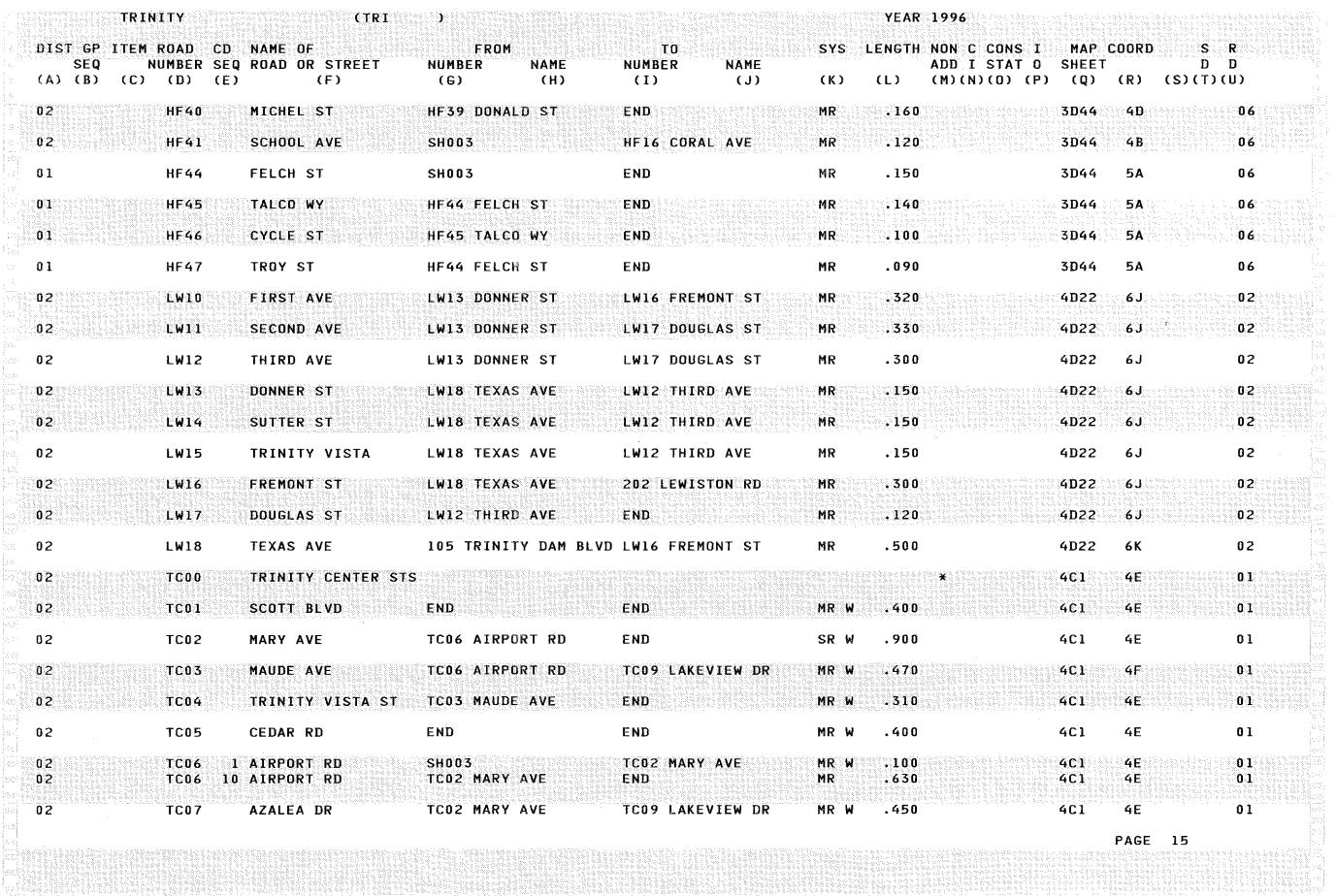
	TRINITY		CTRI)						YEAF	8 1996			
DIST GP SEQ (A) (B)	ITEM ROAD Number (C) (D)	an sa ban sa kang sé aga sa babat s	ME OF AD OR STREET (F)	NUME (g)		NAME (H)	TO NUMBER (I)	NAME (J)	SYS (K)	LENGTH (L)	I NON C CONS I ADD I STAT O (M)(N)(O) (P)	SHEET	COORD (R)	ે શુંદ સ્ટાસ્ટ
02	525	RU	TH DUMP RD	501	MAD R1	VER RD	END		MR	.110		3E	4C	
02	526	RUI	TH AIRPORT RD	504	UPPER	MAD RIV RD	END		MR V	1.070		3E	6 D	
01	527	10 HUL	LL CREEK RD	MEN	C0		END		MR	2.000	ŀ	3F	1E	
01	528	FEL	LDMILLER RD	SH03	56		END		MR	1.000		3 D	10A	
01	529	HOA	AGLIN SCH RD	503	ZENIA	LAKE MTN	ÉND		MR	.350		3E	8 B	
01	530	TER	RRAL RD	501	MAD RI	VER RD	END		MR	.800	I	3E	3 C	
01	531	OLI	D SCH HOUSE RD	503	ZENIA	LAKE MTN	END		MR	1.300		3E	10B	
01	532	s or director in the structure structure	STICE RD crwheat LN.	517	e se	S RANCH RD	END		MR	.700		3E	6A	
01	536	RUA	EH DUMP-RD	514	HOLLY		END		MR W	1.090	1	3E	4C	
01	537	SOL	JZA RD	501	MAD RI	VER RD	501 MAD	RIVER RD	MR W	.900		3 E	5D	
01	538	OLE	D BLUEF RD	516	BLUFF	RD	END		MR	.070		3E	6A	
01	539	ZEN	NIA BLOCKSBURG	516	BLUFF	RD	END		MR	.160		3E	6 A	
02	HFOO	НАҮ	FORK STREETS								×	3D44	4 B	
02	HF02	CL I	INIC AVE	SHOO	3		SH003		MR	.240		3D44	4B	
02	HF 0 3	MAN	ZANITA AVE	END			8046		MR	.210		3D44	4C	
02	HF05	HUM	1BOLDT ST	HF03	MANZA	NITA AVE	HF07 OAK	(AVE	MR	.110		3D44	4C	
02	HF06	HUM	1BOLDT ST	HF03	MANZA	NITA AVE	END		MR	.170		3D44	4C	
02	HF07	OAK	(AVE	END			END		MR	.510		3D44	40	
02	HF09		IAVE		SHAST	A ST	HF19 TRI	NITY ST	MR	.060		3D44	4D	
02	HF10		REST AVE	SHOO			END		MR	.480		3D44	4D	
02	HF11		NSTA ST		FORES		HF09 ASH		MR	.210		3D44	4D	
02	HF12		DRONE AVE		MORGAN		HF13 PIN		MR	.380		3D44	5C	
02	HF 1 3	na se provinsi na se	IE AVE		MORGAN	an ananan na karan manina ar	an shara ta	SBURY RD	MR	.450		3D44	5C	
02	HF14	SEB	BRING RD	319	MORGAN	HILL	END	and the second second second second	MR	.190		3D44	5D	
													PAGE	13



	TRINITY	(TRI	• •		TA		SYS	LENGTH	Nſ
DIST GP I SEQ	TEM ROAD CD	NAME OF Road or street	FROM NUMBER	NAME	TO NUMBER	NAME	assitted and the	en de la companya de La companya de la comp	A
-	(C) (D) (E)		(G)	(H)	(I)	(1)	(K)	(L)	(1
02	HF15	MAIN ST	SH003		END		MR	.100	
02	HF16	CORAL AVE	HF02 CLIN	IC AVE	HF41 SCH	DOL AVE	MR	.180	
02	HF17	KYLER AVE	319 MORGA	N HILL	END		MR	.250	
02	HF18	R JESSE ST	HF17 KYLE	R AVE	END		MR	.050	
02	HF19	TRINITY ST	SH003		SH003		MR	.260	n de serie de Serie de Serie de Reserver
02	HF20	GENEST ST	319 MORGA	N HILL	END		MR	.170	ł
02	HF21	BEALS ST	SH003		END		MR	.200	
02	HF22	RESERVOIR RD	SH003		END		MR	.350	
02	HF23	CENTER ST	320 KINGS	BURY RD	HF13 PIN	E AVE	MR	.300	J
02	HF25	LOCUST ST	319 MORGA	N HILL	END		MR	.200	
02	HF26	STORTZ RD	320		END		MR	.090	n Million Jacobson Jacobson Million Million
02	HF27	BRIDGE RD	HF07 OAK	AVE	319 MORG	AN HILL	MR	.400)
02	HF28	CIRCLE DR	301 HYAMF	OM RD	HF30 VIS	TA LN	MR	. 328	3
02	HF 29	HIGHLAND DR	HF28 CIRC	LE DR	HF30 VIS	TA LN	MR	,550	כ
02	HF 30	VISTA LN	HF29 HIGH	ILAND DR	END		MR	.170	۵
02	HF31	OLIVA DR	323 BRADY	Y RD	END		MR	.52(D
	HF32	MEADOW DR	323 BRADY		END		MR	.51(D
02	HF 3 3	LAUREL DR	323 BRAD	<u>en pa anificial de la cons</u> tra	END	a na ang ang ang ang ang ang ang ang ang	MR	.270	0
02				STA ST	HF40 MIC	HELST	MR	.120	0
02	HF34	LE ROY ST	SH003		HF16 COF		MR	.11	0
02	HF35	COMMUNITY DR	gi i sanga ing kata sa kata.		END	Angle in the second	MR	.08	0
02	HF36	KAMISKY RD		ERVOIR RD		ana ang kanang kana Na kanang kana	MR	.25	
0.2	HF37	MARVEL ST	HF10 FOR		END	MEL CT	MR	.06	
02	HF38	GLADYS ST	HF37 MAR		HF40 MI(HEL SI	<u>Olines Circes Circ</u>	1945 S. 1938 S. 1917 1	
02	HF39	DONALD ST	HF37 MAR	VEL ST	END		MR	.10	U

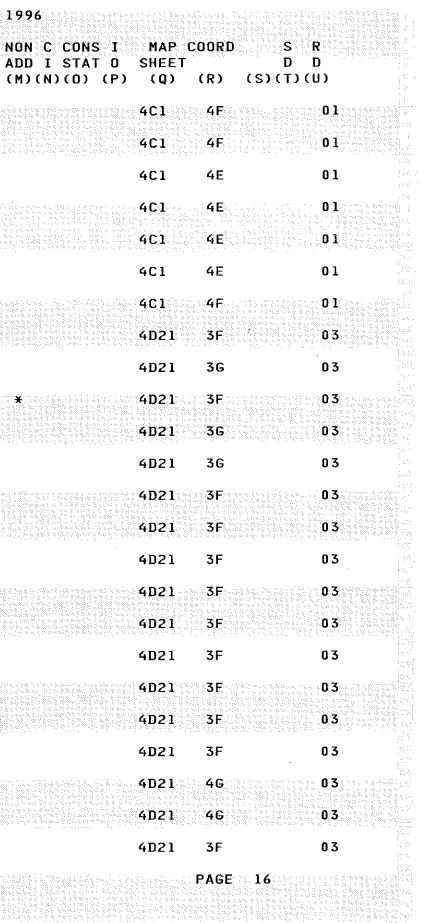


DIST GP	ITEM ROAD CI) NAME OF	FROM	τ0	SYS	LENGT
SEQ (A) (B)	NUMBER SE (C) (D) (E	-	NUMBER NAME (g) (h)	NUMBER NAME (I) (J)	(K)	(L)
02	HF 4 0	MICHEL ST	HF39 DONALD ST	END	MR	.16
02	HF41	SCHOOL AVE	SH003	HF16 CORAL AVE	MR	.12
01	HF44	FELCH ST	SH003	END	MR	.15
01	HF45	TALCO WY	HF44 FELCH ST	END	MR	.14
01	HF46	CYCLE ST	HF45 TALCO WY	END	MR	.1(
01	HF47	TROY ST	HF44 FELCH ST	END	MR	.09
02	LW10	FIRST AVE	LW13 DONNER ST	LW16 FREMONT ST	MR	. 37
02	LW11	SECOND AVE	LW13 DONNER ST	LW17 DOUGLAS ST	MR	.3
02	LW12	THIRD AVE	LW13 DONNER ST	LW17 DOUGLAS ST	MR	. 3
02	LW13	DONNER ST	LW18 TEXAS AVE	LW12 THIRD AVE	MR	.1
02	LW14	SUTTER ST	LW18 TEXAS AVE	LW12 THIRD AVE	MR	•1
02	LW15	TRINITY VISTA	LW18 TEXAS AVE	LW12 THIRD AVE	MR	.1
02	LW16	FREMONT ST	LW18 TEXAS AVE	202 LEWISTON RD	MR	• 31
02	LW17	DOUGLAS ST	LW12 THIRD AVE	END	MR	.1
02	LW18	TEXAS AVE	105 TRINITY DAM BL	VD LW16 FREMONT ST	MR	.5
02	TCOO	TRINITY CENTER S	TS			
02	TC01	SCOTT BLVD	END	END	MR W	. 41
02	TC02	MARY AVE	TC06 AIRPORT RD	END	SR W	. 91
02	TC03	MAUDE AVE	TCO6 AIRPORT RD	TC09 LAKEVIEW DR	MR W	• 4
02	TC04	TRINITY VISTA ST	TCO3 MAUDE AVE	END	MR W	.3
02	TC05	CEDAR RD	END	END	MR W	.4(
02 02	TC06 TC06 1	1 AIRPORT RD 0 AIRPORT RD	SH003 TCO2 Mary Ave	TCO2 MARY AVE END	MR W MR	.10
02	TC07	AZALEA DR	TC02 MARY AVE	TC09 LAKEVIEW DR	MR W	.4!



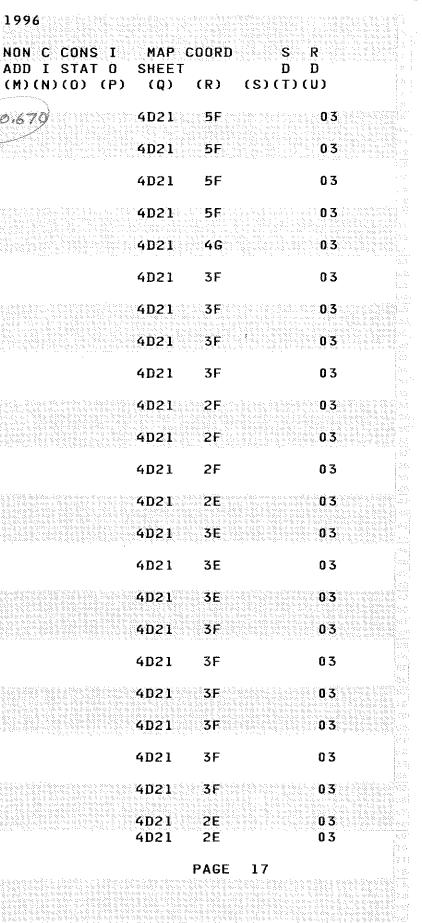
	TRINITY	(TRI	Э			YEAR
(注意) ひがい ちょうがいしょうかいしょう	ITEM ROAD CD	한 승규는 것 같은 것 같아요. 것 같은 것은 것이라는 한 것은 것 같은 것 같이 한 것 같은 것 같아요.	FROM	To	SYS	LENGTH
SEQ (A) (B)	(C) (D) (E	Q ROAD OR STREET) (F)	NUMBER NAME (G) (H)	NUMBER NAME (I) (J)	(K)	(L)
02	TC08	ANN AVE	TC09 LAKEVIEW DR	END	MRW	.250
02	TC09	LAKEVIEW DR	TCO6 AIRPORT RD	TC14 LAURA LN	MR W	.530
12	TC10	ELEÁNORE LN	TCO2 MARY AVE	END	MR W	.110
)2	TC11	MARILYN LN	END	END	MRW	.540
)2	TC12	JULIE ST	TC07 AZALEA DR	END	MR W	.030
)2	TC13	JUDY ST	TCO7 AZALEA DR	END	MR W	.030
12	TC14	LAURA LN	TC11 MARILYN LN	TC09 LAKEVIEW DR	MR W	.080
12	A101	BREMER ST	SH299	END	MR	.080
02	WVA02 1	O WASHIANGTON ST	SH299	END	MR	.570
)2	WVA00	WEAVERVILLE STS				
02	WVA01	MT VIEW ST	SH299	END	MR	.600
02	WVA02	WASHINGTON ST	WVA03 MILL ST	SH299	MR	.190
)2	WVA03	MILL ST	SH299	WVA15 TIMBER RID	GE MR	1.080
)2	WVA04	BALLYVIEW ST	WVA03 MILL ST	END	MR	.050
02	WVA05	LORENZ RD	SH299	END	MR	.110
02	WVA06	CARSON ST	225 OREGON ST	WVA07 SPANN ST	MR	.100
02	WVA07	SPANN ST	WVA06 CARSON ST	225 OREGON ST	MR	.090
02	WVA08	PINE SONG LN	225 OREGON ST	END	MR	.100
02	WVA09	HAWTHORNE ST	225 OREGON ST	END	MR	.110
02	WVA10	SAM LEE DR	225 OREGON ST	END	MR	.140
02	WVA11	VIRGINIA ST	WVA03 MILL ST	END	MR	.100
02	WVA12	LONG STREET	WVA01 MTN VIEW ST	END	MR	.100
02	WVA13	MASONIC LANE	SH299	END	MR	.560
	WVA14	MOON ALLEY	WVA08 PINE SONG LN	END	MR	.110

05/19/97

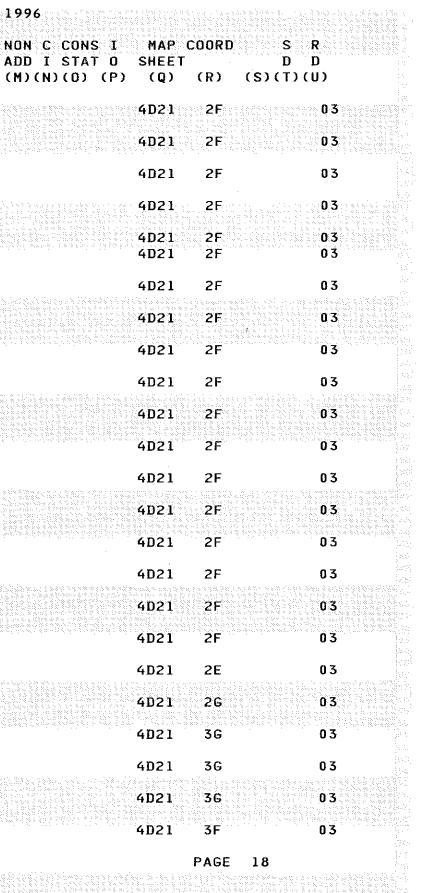


and a second second

에 이가에 가지 않는 것같은 것 같은 것 같은 것은 것은 것을 것을 것을 것을 수 있는 것 같이 가지?
SYS LENGTH NON C CO ADD I ST (K) (L) (M)(N)(O
MR .610 0.670
MR .240
MR .090
MR .130
MR .020
MR .450
MR
MR .070
MR .160
R MR .340
MR .230
MR .100
MR .100
MR .110
MR .060
MR .050
S MR .200
S MR .050
MR .070
MR .080
MR .265
MR .013
MR .170 H RD MR W .050




DIST GP SEQ (A) (B)	ITEM ROAD CD NUMBER SEC (C) (D) (E)	NAME OF ROAD OR STREET (F)	FRC NUMBER (G)	M NAME (H)	TO NUMBER (I)	승규 학자 우님이 있다. 승규는 것을 다 승규는 것을 수많이 것 같	SYS (K)	10010	NG (L)
02	WVC41	RED HILL RD	SH299		END		MR		•2!
02	WVC42	C-D LOOP	WVC40 ME	MORIAL DR	WVC42	C D LOOP	MR		•2
02	WVC43	GARDEN GULCH ST	SH299	· · ·	WVC47	EASTER AVE	MR		. 2
02	WVC44	COURT ST	SH299		WCV46	WATERWORKS AVE	MR		.2
02 02	WVC45 WVC45 10	TAYLOR ST D Taylor St	END NF BDRY		NF BDR END		MR MR		.3
02	WVC46	WATERWORKS AVE	WVC45 TA	YLOR ST	WVC56	RIDGE TOP DR	MR		. 0
02	WVC47	EASTER AVE	WVC45 TA	YLOR ST	END		MR	W	. 5
02	WVC48	BARBARA AVE	END		END		MR	W	.4
02	WVC49	ELTAPOME HEIGHT	WVC47		END		MR	W	.0
02	WVC50	MULLIGAN ST	SH003		SH003		MR		. 3
02	WVC51	WILLOW ST	WVC50 MU	LLIGAN ST	WVC53	MANZANITA DR	MR	999999999 19999999 199999	.1
02	WVC52	KELSO AVE	WVC53 MA	NZANITA DR	END		MR		.2
02	WVC53	MANZANITA DR	WVC50 MU	LLIGAN ST	WVC51	WILLOW ST	MR		. 3
02	WVC54	PINE ST	WVC50 MU	LLIGAN ST	WVC53	MANZANITA DR	MR	પ્લેસ એસ પ્રેસ્ટ્ર સ્ટેસ સંસંગ્લેસ સ્ટેસ્ટ્રેસ્ટ્રેસ્ટ્રેસ્ટ્રેસ્ટ્રેસ્ટ્રેસ્ટ્રેસ્ટ્રેસ્ટ્રેસ્ટ્રેસ્ટ્રેસ્ટ્રેસ્ટ્રેસ્ટ્રેસ્ટ્રેસ્ 	. 1
02	WVC56	RIDGE TOP DR	WVC46 WA	TERWORKS AVE	END		MR	gerene en en e	. 0
02	WVC57	RIDGE RD	WVC47 EA	STER AVE	END		MR	W	. 3
02	WVC58	UNION ST	SH299		END		MR		. 0
02	WVC59	VICTORY LN	WVC40 ME	MORIAL DR	WVC59	VICTORY LN	MR	adama	.2
02	WVC60	RESERVOIR RD	WVC53 MA	NZANITA DR	END		MR		.3
02	WVD70	WEAVER ST	SH299		WVD71	LOWDEN LN	MR	na na serie Registra da serie Registra da serie	•1
02	WVD71	LOWDEN LN	WVA02 WA	SHINGTON ST	WVD70	WEAVER ST	MR	sestation - 1	.2
02	WVD72	SHORT ST	WVD70 WE	AVER ST	END		MR		.1
02	WVD73	BRANNAN ST	WVA02 WA	SHINGTON ST	WVD74	CENTER ST	MR	가지 않는 동네 있다. 동네 같은 사람 가운 것은	.1




COUNTY ROADS MAINTAINED AND OTHER LOCAL ROADS	COUNTY	ROADS	MAINTAINED	AND	OTHER	LOCAL	ROADS
---	--------	-------	------------	-----	-------	-------	-------


DIST	T GP Seq	ITEM ROAD CI	D NAME OF EQ ROAD OR STREET	FROM NUMBER NAME	TO NUMBER NAME	SYS	LENGTH
(A)	(B)		E) (F)	NUMBER NAME (G) (H)	NUMBER NAME (I) (J)	(K)	(L)
02		WVD74	CENTER ST	SH299	WVC44 COURT ST	MR	.370
02		WVD75	NORTH ST	SH003	END	MR	.070
02		WVD76	CEDAR LANE	WVD75 NORTH ST	END	MR	.060
02		WVD77	BARTLETT LN	WVD82 HALLS ALLEY	SH299	MR	.070
02		WVD80	PARK AVE	WVD71 LOWDEN LN	END	MR	.300
02		WVD81	SHARRON CT	WVD73 BRANNAN ST	END	MR	.060
02 02	9	WVD82 8001	HALLS ALLEY Slattery pond RD	WVD77 BARTLETT LN 411 SLATTERY GULCH	WVD73 BRANNAN ST SH299	MR NR	.060
02	9	8003		421 EAST FORK RD	END	NR	.080
02	9	8004	HOBO GULCH RD	421 EAST FORK RD	END	NR	12.380
02	9	8005	BARNEY GULCH RD	421 EAST FORK RD	END	NR	1.000
02	9	8006		8004 HOBO GULCH RD	END	NR	1.000
02	9	8008	CORRAL BOTTOM RD	470 CORRAL BOTTOM RD	327 CORRAL BOTTOM RI) NR	17.250
01	9	8009	EAGLE ROCK RD	8008 CORRAL BOTTOM	END	NR	4.860
01	9	8010	BIG FRENCH CR RD	SH299	END	NR	9.500
01	9	8011		445 FOUNTAIN RANCH	445 FOUNTAIN RANCH	NR	.160
01	9	8012		447 SOUTH FORK RD	END	NR	.480
01	9	8013	ZEIGLER POINT RD	442 WALLEN RCH RD	END	NR	3.590
01	9	8014	NEW RIVER RD	402 DENNY RD	END	NR	1.330
02	9	8015	GLENISON GAP RD	SH299	END	NR	3.440
02	9	8016	SIDNEY GULCH RD	WVC40 MEMORIAL DR	END	NR	2.250
02	9	8017	LWR RATTLESNAKE RD	SH036	353 RATTLESNAKE RD	NR	2.900
02	9	8021		WVD80 PARK AVE	END	NR	.180
02	9	8023	HOADLEY PEAKS RD	212 LEWISTN TURNPIKE	SH299	NR	5.640



		TRINITY		CTRI)							YEAR
DIS	나는 영국에 주걱적 것	다 옷 집 옷에 들었다. 한 것 것 것 것 것 것 같아요. 것 것	영 이야는 이영상 -	NAME OF		FROM		이 영양을 알려주요.	ТО		SYS	LENGTH
(A)	SEQ (B)	NUMBER (C) (D)	SEQ (E)	ROAD OR STREET (F)	NUME (G)		NAME (H)	NUMB		IAME (J)	(К)	(L)
02	9	8024			105	TRINITY	DAM BLVD	SH29	9		NR	1.500
02	9	8026		INDIAN CREEK RD	SH29	9		END			NR	.350
)2	9	8030	5	OAK RIDGE RD	803]	INDIAN	VLY RD	DIST	01 BDRY	nan kina kenyadan hadi kara dan K	NR	2.850
1	9	8030	10	OAK RIDGE RD	DIS	02 BDR	Y Pérségyitési	8031	INDIAN	VLY RD	NR SSSS	11.200
02 01	9 9	8031 8031	지원 이 나와 잘 한 나와 있는 것	INDIAN VALLEY RD INDIAN VALLEY RD	6 - N N. H. N. 197	TULE CR 02 BDR	6 10 4 10 1 7 7 7 7 7 8 8 8 8 8 8 8	er a des a fille	01 BDRY OAK RII	a na kalabasé kalèb déné balan kalèb	NR NR	3.400 9.530
5126.) 1	9	8032	T U	TUBIAN WALTEN ND	14414110	OAK RI	97992222222222222 	e Reise sont finse I	INDIAN	en e son de rel seux y se pour	NR	3.920
	9		. toya taliyong 12. kg	LIMEDYKE LO RD				END		· · · · · · · · · · · · · · · · · · ·	NR	7.880
1		8033										
1	9	8034		RAGAN MEADOWS RD	(seiter)	INDIAN	1983-8018191978,2013. 	<u>et El E</u> l Colo.	RATTLESN		NR	10.930
12	9	8035		PLUMMER L O RD	353	RATTLES	NAKE	END			NR	5.120
2	9	8036		BARKER CREEK RD	331	BARKER	CR RD	END			NR	1.180
2	9	8037		BRIDGE GULCH RD	302	WILDWOO	D RD	SHOO	3		NR	7.610
12	9	8038			353	RATTLES	NAKE	END			NR	.310
1	9	8039		BRAMLET RD	SHO3	6		8043	WLDWOOD	MAD RIV	NR	16.500
2	9	8040	6 536 5.71.5 56 5	OLD COLD CREEK RD	SH03	v Estador en súe alebi		ka kutu di seksi S	WILD-MA	D RD	NR	.720
2	9 9	8040 8040	_	OLD COLD CREEK RD OLD COLD CREEK RD	8043 SH03		D MAD RIV		6 WILDWOOD	RD	NR NR	.420 .520
) 1	9	8041/	4	CHROME MINE RD	353	RATTLESI	NAKE RD	352B	CHROME	MINE RD	NR	.600
)1	9	80411	B	ROAD GULCH RD	351	TRINITY	PINES	354	POST MTN	RD	NR	1.750
01	9	8042	ly to fill y y y y th	RED MTN MOTORWAY	8039	BRAMLE	T RD	8066	LTTL BL	ACK ROCK	NR	12.270
)2	9	8043		WILDWOOD MAD RIV R	SH03	6		524	BARRY CR	RD	NR	38.650
02	9	8046			HF03	MANZAN	ITA AVE	END			NR	.110
)1	9	8051		CEDAR CAMP RD	8058	HORSE I	RIDGE LO	501	MAD RIVE	RRD	NR	8.030
1	9	8052		NO FK MAD RIVER RD	501	MAD RIVI	ER RD	END			NR	.840
)1	9	8053		SO FK MAD RIVER RD	501	MAD RIV	ER RD	END			NR	4.490
01	9	8054	- Constrant	COUNTY LINE CR RD	SH36			END	있는 것 & 'e) 것 ~ 한 * M 것 e *	lan ang sang sang sang sang sang sang sa	NR	3.680



DIST GP SEQ	ITEM ROAD Number	87 S. November 19, 1997 - 1997 - 1997 - 1997 - 1997 - 1997 - 1997 - 1997 - 1997 - 1997 - 1997 - 1997 - 1997 - 1	NAME OF Road or street	FROM NUMBER	NAME	TO NUMBER	NAME	SYS	LENGT
(A) (B)		(E)	(F)	(6)	(H)	(1)	(J)	(K)	(L)
01 9	8055		MAD RIVER ROCK LO	SH036		END		NR	7.89
01 9	8056		SO FORK MT RD	SH036		HUM CO		NR	15.41
01 9	8057		KLONDIKE MINE RD	SH036		END		NR	1.71
01 9	8058		HORSE RIDGE LO	SH036		8043 WLDWI	DOD MAD RI	V NR	22.80
01 9	8059		LASSICS LO RD	502 RUTH Z	'ENIA RD	END		NR	9,95
01 9	8060			503 ZENIA	LAKE MTN	502 RUTH 2	ZENIA RD	NR	2.49
02 9	8061		HALL CITY CR RD	8062 DEER	LICK KNOB	302 WILDW(DOD RD	NR	4.72
02 9 02 9	8062 8062		DEER LICK KNOB RD Deer lick knob RD	335 DEER L Sha co rd	ICK SPRGS	SHA CO RD Sho36	18005	NR NR	13.60 7.39
02 9	8063		E FK HAYFORK RD	343 E FK H		END		NR	1.62
01 9	8065		RED MTN RD		ITN MTRWAY			NR	.54
01 9	8066		LITTLE BLACK ROCK	END		SHA CO		NR	6.48
	8067		E COUNTY LINE RD	SH299		SHA CO (21	10021	NR	19.06
				8067 E COU	NTV LINE	END	JUUZ)	NR	19.08
	8068		BULLY CHOOP MT RD DEERLICK SPRGS RD			END		NR	2.73
	8069		EAST WEAVER CR RD			END		NR	.80
02 9	8070		EASI WEAVER UR RU						
02 9	8071			229 LTTL B	RUWNS LR	END		NR	1.19
02 9	8073		MULE CREEK RCH RD	SHOO3	~ ~ ~~	8080		NR	1.35
02 9	8076		BUCKEYE RIDGE RD	113 SLATE		END		NR	6.39
02 9	8077		MONTGOMERY CR RD	8076 BUCKE		END		NR	3.16
02 9	8079		GRANITE PK RD	134 RAINIE		END		NR	4.54
02 9	8080		MULE CREEK RD	134 RAINIE		END		NR	2.57
02 9	8081		RMSHRN MUMBO CR RD	133 RAMSHO	RN RD	133 RAMSHO	JRN RD	NR	9.16
02 9	8082	er and an an an and an and an	TWIN LAKES RD	8081 RAMSH	ORN MUMBO	END	a an ana amin'ny desiman'n' dia 2008-011. I	NR	4.16




																ome	. 20													
		TRIN	ITY				(т	RI)											YE A	R 19	996								
DIST (A)	SEQ	Ň	しょうえきしんろ	and sheet in	NAME Road	・ん じ れいさき 深語		T	NUM (G		N A	AME (H)		NUME (I)			ME J)		SYS (K)	LENG1 (L)	AI)N C)D I 1)(N)	STA'	ТО	SHE	ΞT	ORD R)		SR DD T)(U)	
02	9		808	5	TAMAF	ACK	LAKE	RD	808	2 TWII	N LAK	(ES R	D	END				ŀ	١R	.54	0				5C		4A			
02	9		808	4	BONAN	NZA K	ING	RD	106	EAST	SIDE	ERD		END				ŀ	١R	8.1]	0				4C		6G			
01	9		808	6	LOWER	RWES	TSI	DE RI	D END					502	RUTH	ZENI	A RD	٢	NR	8.67	0				3E		2B			
02	9		808		BIG (324		G CRE	EEK R			DUTCI	I CR	RD		1R	14.40					3D	e da al prese Alguna di de Si Maria di de Si Nana di da da	5G			
02	9		8081	8	TANNE	ERY G	LUCH	RD	SHO	03				END				h	IR W	1.10	0				40	1	0 C			
রাজীয় উদ্ধা হিমান	4949283	a ang ising ing ing ing ing ing ing ing ing ing											9-9366			s kralik in sign	Na Storigan							un takan taka un kata Kataba utaka kataba kata	a filosoficial de la compañía Como de la compañía d	a a gran a s				
ana ang ang ang ang ang ang ang ang ang		ne k ne weke		UNR (1993).		9 N.Y. 19 N.Y.	ana ƙasar	999, 20 CM C	1 <u>. 1917</u> 1988 9	en en general de la di	dal mu provensi				1) w (91) w (al libber i este s	Sec.398 6.3	en et litter (1997)		191-419-694 -	ul fer eiser	% '	ing parati	· · ·			ng sist	en uite el nu	
																										,				
															n an								913-7-6-7-6-7-6 6-8-7-7-7-8- 6-8-7-6-7-8- 6-8-7-7-8- 6-8-7-7-8- 6-8-7-7-8- 6-8-7-7-8- 6-8-7-7-8- 6-8-7-7-8- 6-8-7-7-8- 6-8-7-7-8- 6-8-7-7-8- 6-8-7-7-8- 6-8-7-7-8- 6-8-7-7-8- 6-8-7-7-8- 6-8-7-7-8- 6-8-7-7-8- 6-8-7-7-8- 6-8-7-7-8- 6-8-7-7-8- 6-8-7-7-8- 7-8-7-7-8- 7-8-7-7-8- 7-8-7-7-7-8- 7-8-7-7-7-7		n shi shi shi Na ƙasarta Shi shi shi shi		1912 - 1914 - 1944 1939 - 1939 - 1945 1937 - 1937 - 1945 1937 - 1945 - 1945 1947 - 1947 - 1947 1947 -		e de tradición de la composition de tradición de la composition de la composition de la composition de la composition de la composition de la composition de la composition de de la composition de la composition de de la composition de la composition de de la composition de la composition de de la composition de la composition de de la composition de la composition de la composition de la	
al a car a Mira	a the second second second	an waxaa ah	an tua utah di d	1409XJV)			e a na an a	an an Antair	a a a a ta	a wasan yo gaabha	an a	gerst state of the	- wat Maarwo	in the second	al ea bith with	era d'an Sa	an arrai Xre		es en la classique	9 9	na ayé anar s	tis ki a lava	8 N.T.L			Selver 14	. Ng Na wa	Server w	e of the second of the	ana alia dikina selit Katika panja kasa
						92.03.94.99					are ruse.		89 8 C C C				સક્રે પ્રદુષ્ટ્ર શ્રેષ્ઠ ક્			e sekitet.	9999999 1		e na digite			000000		19.962.949	가는 가지 않는 	
														dia Angola Singgi ang ang										e Sing bar. A Sing bar. A Sing bar.	ala da angel Na Singang I	ferfori e Gelovier Gelovier	g dig dinana Na a gi nan Na a gi nan			
			·																											
																										un stala (s) a Nun y S U B S S Alba U B S S S S S S S S S S S S S S S S S S				
	aligeneta At	a lan an c		erigi waterili e inte	Palmana Wila Acci V				rent d was titles	a la la color de stor e	 Control (1997) 			1914 - N.S.A. ¹⁹	anto, contra com	مر بر بر بر بر ا	and getaction to a		er "Schyrnes Maeche			11 w w w				a di Nati ang				
															민준민들은 감소 등 등		이야지 않는 노랫 가지?	안 온갖 일까 있어?	化化学工作等的分析		i a sere r	200 C 200 C	12.23672		1911 - N. M.	100000092	1273626	83.04 V N M		

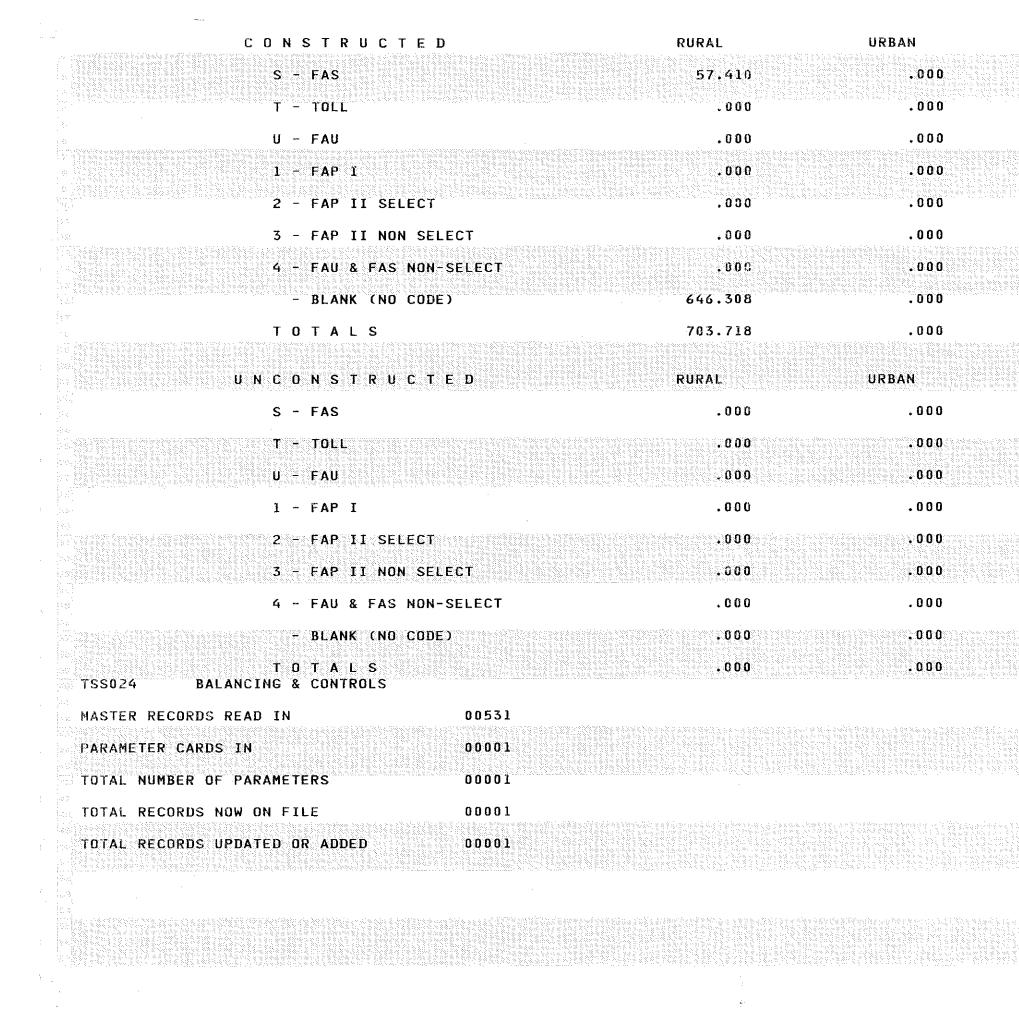
05/19/97

1.1.1





Š.,	0 0		有子 建酸汞 计偶感	2 ± 3	6.8		15	• •	NЗ.							化化化合剂 建合物的复数形式 化乙酰基乙酰基乙酰基乙酰基乙酰基乙酰基								化化汽化化化泵 计公司 化乙基乙基乙基乙基乙基乙基乙基乙基					计网络地名意大利人			eren er en en der Alfreit er ander Alfreit er
	0										化化学 化化学 化化学								the second second second											202		
	8 D																ないと見て代ける。											$\langle \phi_{i} \rangle \langle \phi_$			ŝ	
									金属之子 经公司合计				化化学 化化化化化化化化化化化化化化化化化化化化化化化化化化																			lt. Ka
																							化硫酸盐 合語 發現 经过程公司 计分词									
															-0.00										などにあるで、							11
						2 12 14 16 16 16 16 16 16 16 16 16 16 16 16 16												化乙酰胺 化合合物 化合合物 化合合物 化合合物 化合合物				化化学 化化学 化化学 化化学 化化学 化化学 化化学 化化学 化化学										
									1. 1. 1. 1. 1. 1. 1. 1. 1. 1. 1. 1. 1. 1																							
					1. 1. 1. 1. 1. 1. 1. 1. 1. 1. 1. 1. 1. 1							a name of a lo									10. 10 M 10. 10 M			and the strict of strict		2010 2 1 2 1 1 1	2000000					7



TOTAL				
57.	410 000			
	000 000 000			
	000 000 308			
703. Total				
	000 000 000 000			
	000 000 000			
	000	PAGE	Û	
				1 A 4